
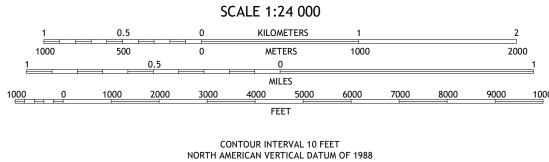


..FWS National Wetlands Inventory Not Available

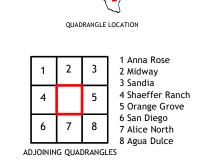
Produced by the United States Geological Survey



Grid Zone Designation



This map was produced to conform with the National Geospatial Program US Topo Product Standard.



Secondary Hwy -

Interstate Route

Ramp

Local Road

State Route

4WD

US Route