


³⁰84^{000m}N ⁶23^{000m}E -97.7500°

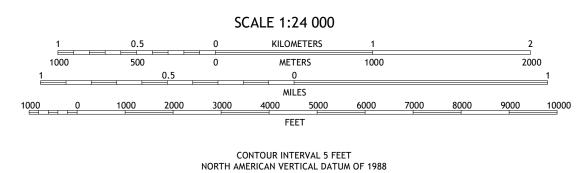
Produced by the United States Geological Survey
North American Datum of 1983 (NAD83)
World Geodetic System of 1984 (WGS84). Projection and
1 000-meter grid:Universal Transverse Mercator, Zone 14R

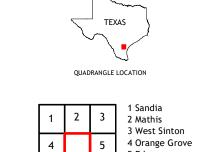
27.8750°

-97.8750°



Grid Zone Designation







22

21