





0° 23′ 7 MILS

MR

47'30"

TEXAS

Las Tiendas

Cerritos Blancos

Dolores Ranch

QUADRANGLE LOCATION

Pinto Creek


San Pedro Hill


South of San Pedro Hill

ADJOINING 7.5' QUADRANGLES TX 2799-331

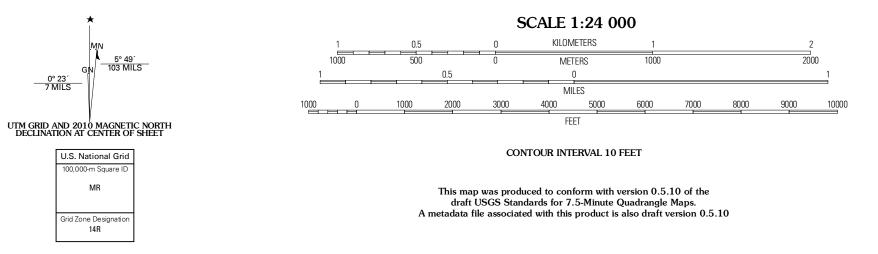
Big Apache Hill

Palafox SW





Produced by the United States Geological Survey North American Datum of 1983 (NAD83) World Geodetic System of 1984 (WGS84). Projection and 1 000-meter grid: Universal Transverse Mercator, Zone 14R 10 000-foot ticks: Texas Coordinate System of 1983 (south zone)





2010