

Secondary Hwy

Interstate Route

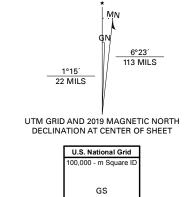
Ramp

..FWS National Wetlands Inventory 2004 - 2008

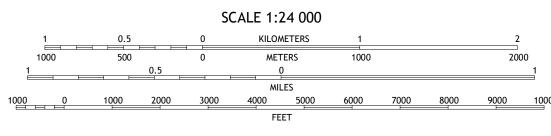
Produced by the United States Geological Survey

Boundaries...

Wetlands...

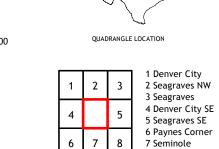


Grid Zone Designation 13S



CONTOUR INTERVAL 10 FEET NORTH AMERICAN VERTICAL DATUM OF 1988

This map was produced to conform with the National Geospatial Program US Topo Product Standard, 2011. A metadata file associated with this product is draft version 0.6.18



ROAD CLASSIFICATION

US Route

Local Connector \_\_\_\_\_

State Route

Local Road

4WD