
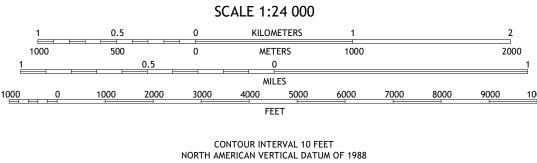


..FWS National Wetlands Inventory Not Available

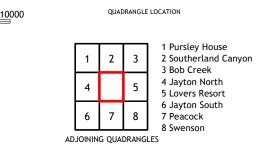


LB

Grid Zone Designation



This map was produced to conform with the National Geospatial Program US Topo Product Standard.



Secondary Hwy -

Interstate Route

Ramp