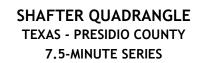
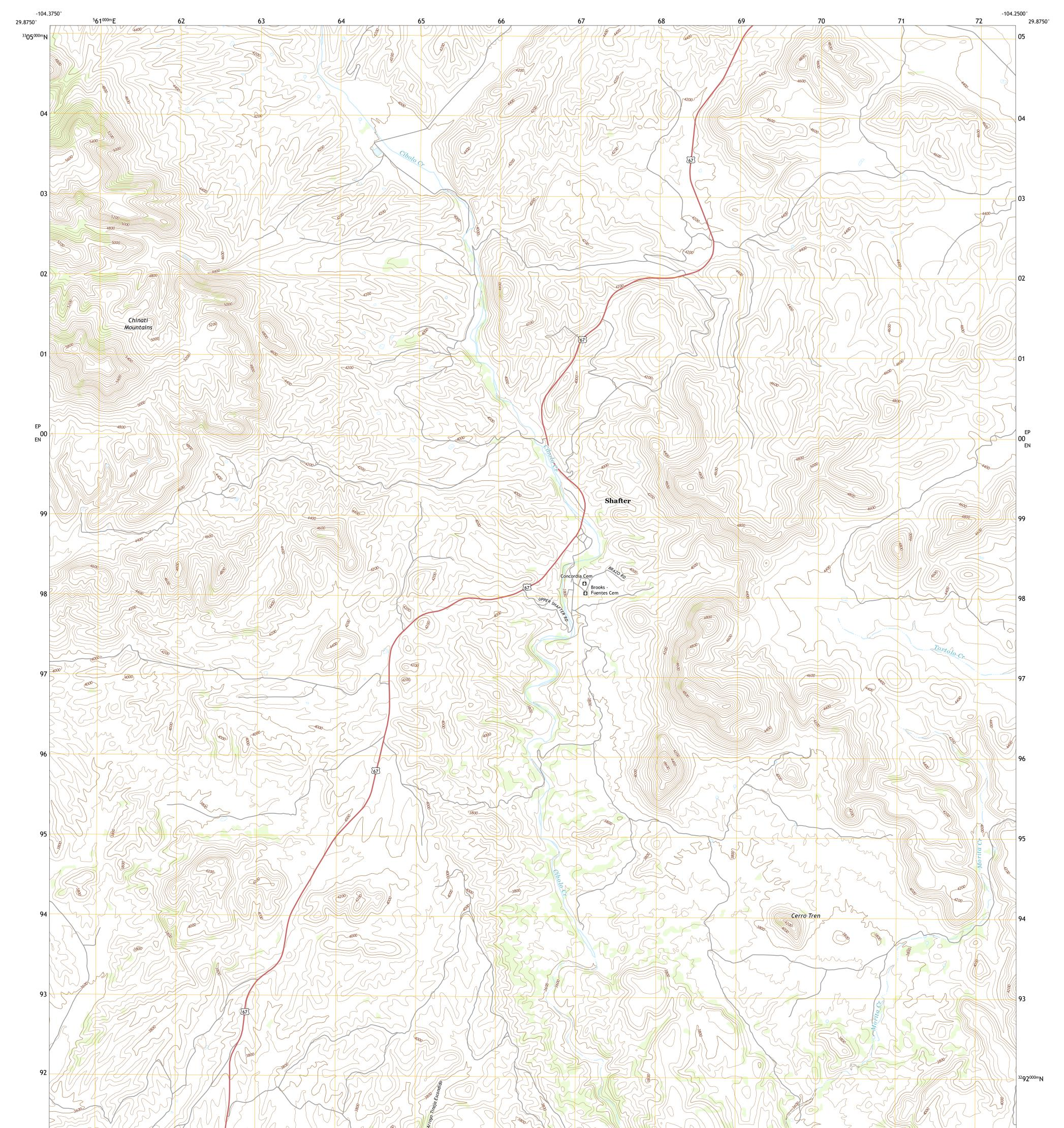


## U.S. DEPARTMENT OF THE INTERIOR U.S. GEOLOGICAL SURVEY





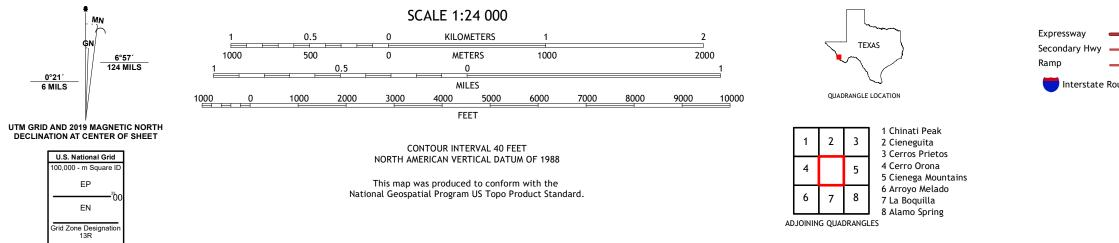




Produced by the United States Geological Survey North American Datum of 1983 (NAD83) World Geodetic System of 1984 (WGS84). Projection and 1 000-meter grid:Universal Transverse Mercator, Zone 13R This map is not a legal document. Boundaries may be generalized for this map scale. Private lands within government reservations may not be shown. Obtain permission before entering private lands.

.....NAIP, October 2016 - November 2016 U.S. Census Bureau, 2015 - 2018 .....GNIS, 1979 - 2015 .....National Hydrography Dataset, 2002 - 2018 .....National Elevation Dataset, 2020 .....Multiple sources; see metadata file 2019 - 2021 Imagery.... Roads..... Names..... Hydrography..... Contours.... Boundaries.... Wetlands... ..FWS National Wetlands Inventory Not Available

0°21′ 6 MILS



ROAD CLASSIFICATION Local Connector 🛛 🗕 Local Road Secondary Hwy 🗕 \_\_\_\_\_ 4WD \_\_\_\_\_ US Route State Route Interstate Route

