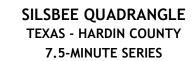
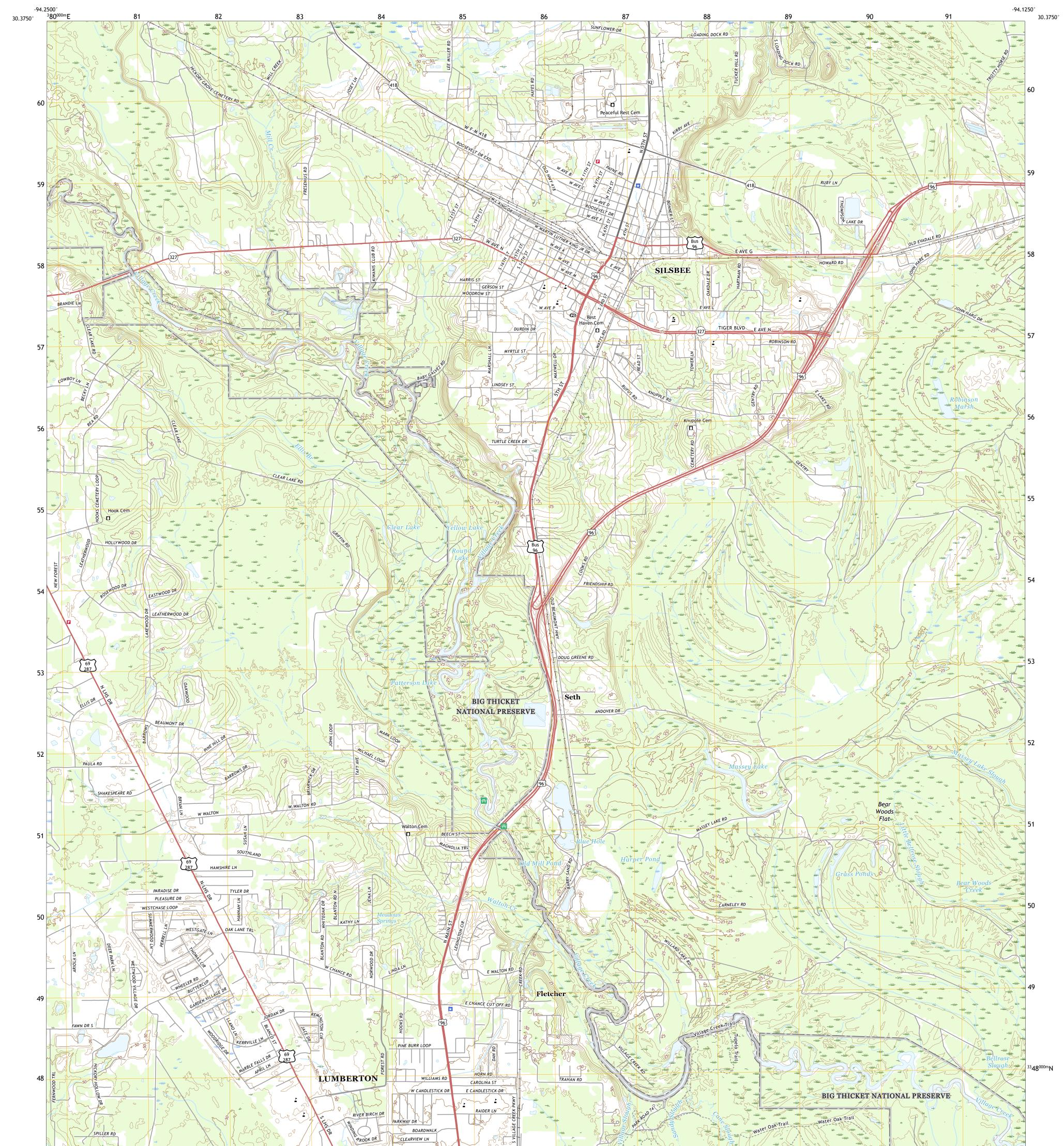


## U.S. DEPARTMENT OF THE INTERIOR U.S. GEOLOGICAL SURVEY



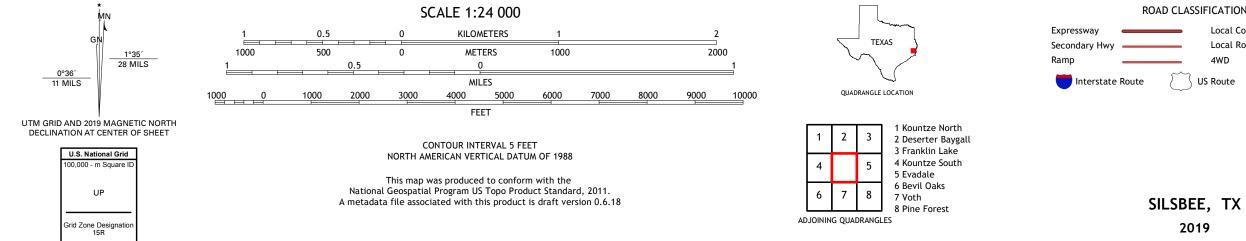






Produced by the United States Geological Survey North American Datum of 1983 (NAD83) World Geodetic System of 1984 (WGS84). Projection and 1 000-meter grid:Universal Transverse Mercator, Zone 15R This map is not a legal document. Boundaries may be generalized for this map scale. Private lands within government reservations may not be shown. Obtain permission before entering private lands.

......NAIP, September 2016 - November 2016 U.S. Census Bureau, 2015 .....GNIS, 1979 - 2018 Imagery... Roads..... Names.... .....National Hydrography Dataset, 2003 -.....National Elevation Dataset, ....Multiple sources; see metadata file 2016 -Hydrography..... 2018 2018 2017 Contours.. Boundaries... Wetlands Inventory 1989 - 1993 ..FWS National Wetlands...





2019

