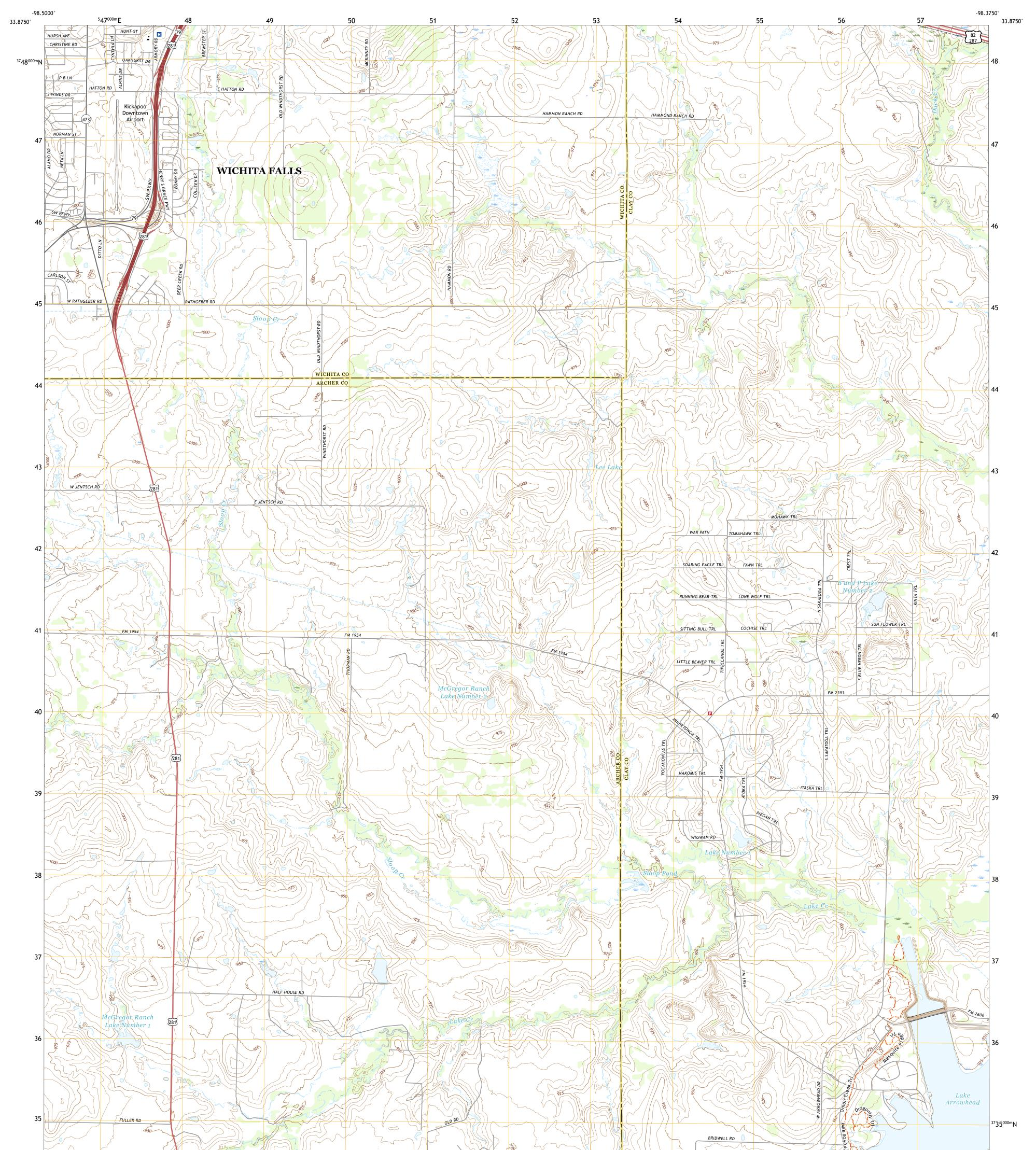



U.S. DEPARTMENT OF THE INTERIOR U.S. GEOLOGICAL SURVEY



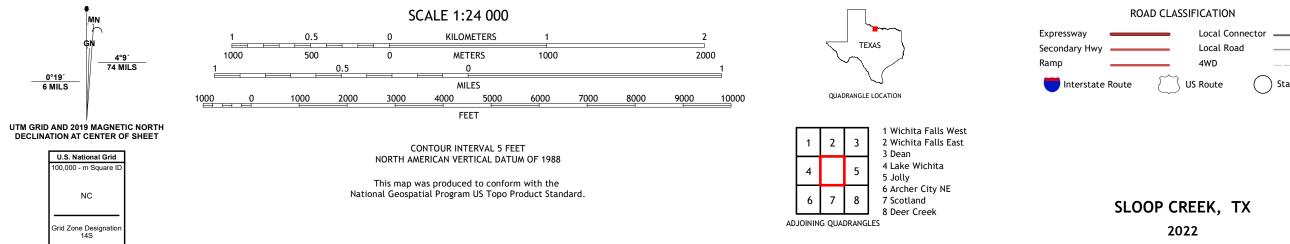
SLOOP CREEK QUADRANGLE TEXAS 7.5-MINUTE SERIES





Produced by the United States Geological Survey North American Datum of 1983 (NAD83) World Geodetic System of 1984 (WGS84). Projection and 1 000-meter grid:Universal Transverse Mercator, Zone 145 This map is not a legal document. Boundaries may be generalized for this map scale. Private lands within government reservations may not be shown. Obtain permission before entering private lands.

......NAIP, September 2016 - November 2016 U.S. Census Bureau, 2015 - 2018GNIS, 2008 - 2021National Hydrography Dataset, 2002 - 2018National Elevation Dataset, 2019Multiple sources; see metadata file 2019 - 2021 Imagery.... Roads..... Names..... Hydrography..... Contours.. Boundaries.... ..FWS National Wetlands Inventory Not Available Wetlands...





State Route