


..FWS National Wetlands Inventory Not Available

Produced by the United States Geological Survey

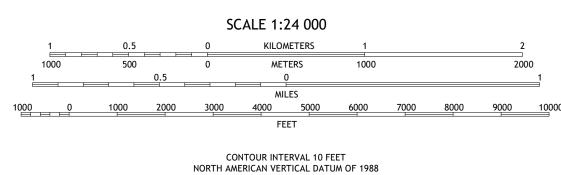
Boundaries...



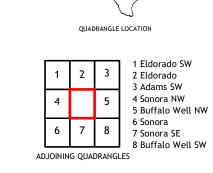
LV

LU

Grid Zone Designation



This map was produced to conform with the National Geospatial Program US Topo Product Standard.



Secondary Hwy -

Interstate Route

Ramp