

..FWS National Wetlands Inventory Not Available

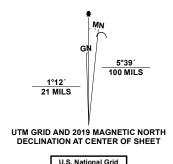
75

Boundaries...

31.3750°

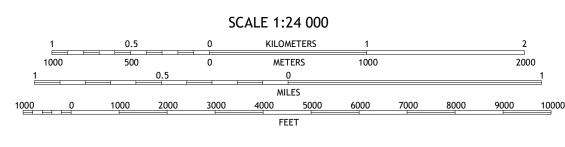
-101.3750°

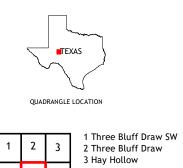
U.S. DEPARTMENT OF THE INTERIOR
U.S. GEOLOGICAL SURVEY



KV

Grid Zone Designation





ADJOINING QUADRANGLES

4 Moore Hill 5 Causey Draw

6 Divide Draw 7 South Mustang Draw SE 8 Rocker B Ranch



²86^{000m}E ₂31.3750°

-101.2500°