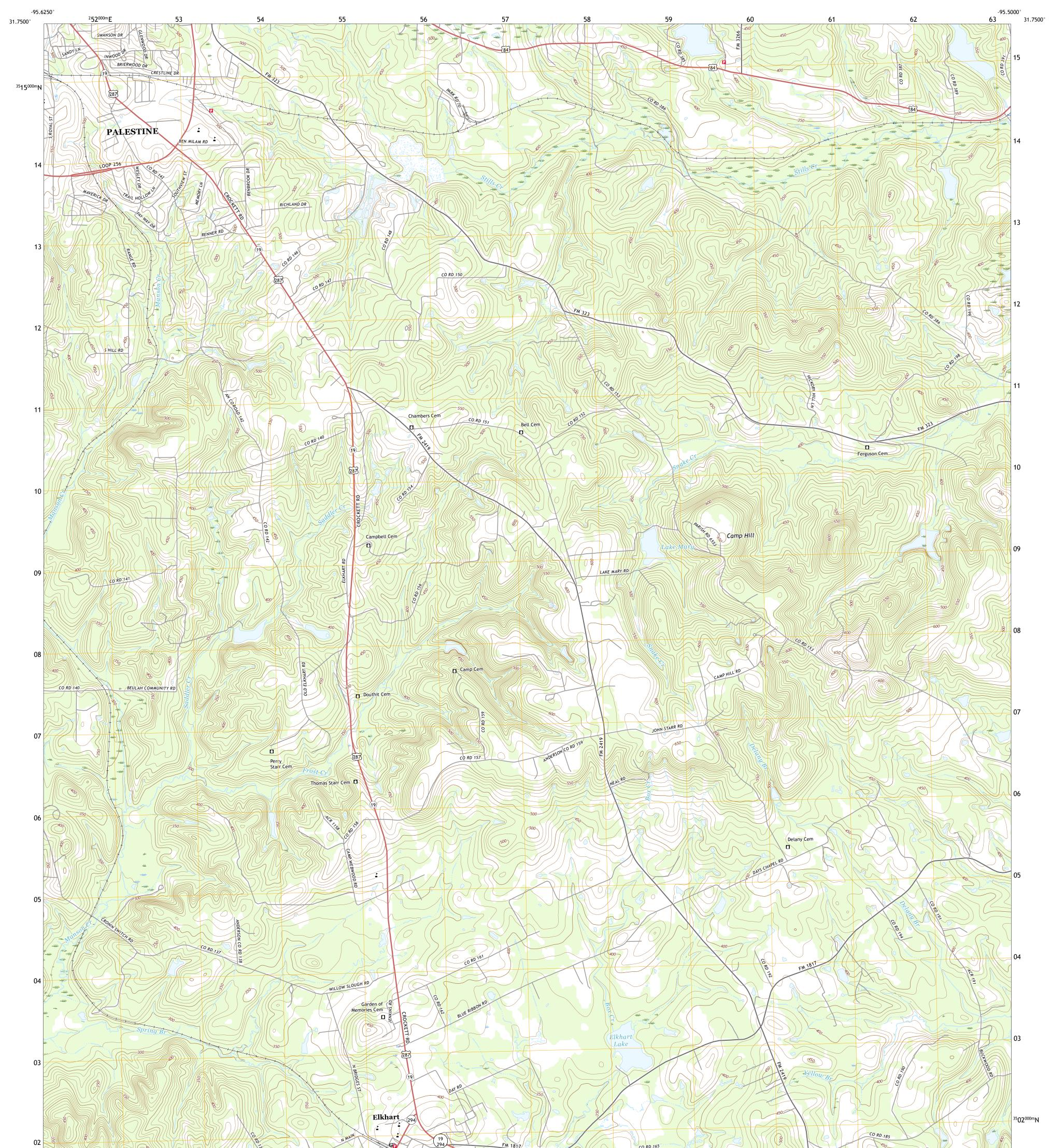
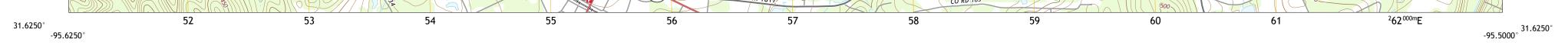


U.S. DEPARTMENT OF THE INTERIOR U.S. GEOLOGICAL SURVEY




SOUTHEAST PALESTINE QUADRANGLE TEXAS - ANDERSON COUNTY 7.5-MINUTE SERIES





Produced by the United States Geological Survey North American Datum of 1983 (NAD83) World Geodetic System of 1984 (WGS84). Projection and 1 000-meter grid:Universal Transverse Mercator, Zone 15R This map is not a legal document. Boundaries may be generalized for this map scale. Private lands within government reservations may not be shown. Obtain permission before entering private lands.

Imagery.....NAIP, September 2016 - November 2016 Roads......GNIS, 1979 - 2018 Names......GNIS, 1979 - 2018 Hydrography.....National Hydrography Dataset, 2002 - 2018 Contours.....National Elevation Dataset, 2003 Boundaries....Multiple sources; see metadata file 2016 - 2017 Wetlands.....FWS National Wetlands Inventory 1980



NSN. 7 6 4 3 0 1 6 3 9 8 3 8 3 NGA REF NO. US GSX24 K 4 2 3 3 4