


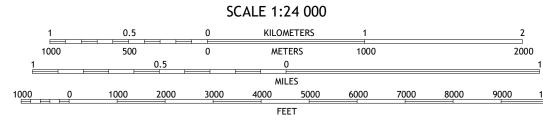


Produced by the United States Geological Survey
North American Datum of 1983 (NAD83)
World Geodetic System of 1984 (WG\$84). Projection and
1 000-meter grid:Universal Transverse Mercator, Zone 13R
This map is not a legal document. Boundaries may be
generalized for this map scale. Private lands within government
reservations may not be shown. Obtain permission before
entering private lands.

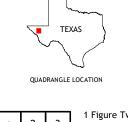


EQ

Grid Zone Designation







1 Figure Two Ranch
2 Seven Heart Gap NW
3 Delaware Ranch
4 Victorio Peak
5 Seven Heart Gap
6 Nutt Ranch
7 Watson Ranch
8 Goat Canyon

ADJOINING QUADRANGLES

Secondary Hwy -

Ramp

Local Connector ——

Local Road

4WD