
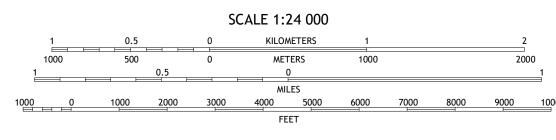


..FWS National Wetlands Inventory Not Available



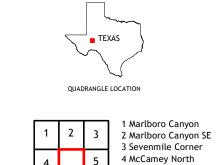
GQ KV

102°W



CONTOUR INTERVAL 20 FEET NORTH AMERICAN VERTICAL DATUM OF 1988

This map was produced to conform with the National Geospatial Program US Topo Product Standard.



ADJOINING QUADRANGLES

5 Rankin

6 McCamey South 7 Table Top Mountain

8 Cedar Canyon

