




..FWS National Wetlands Inventory Not Available

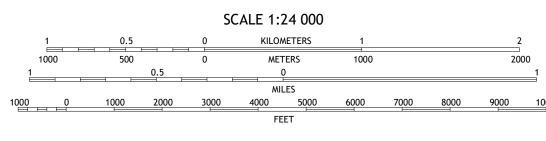
Produced by the United States Geological Survey

Wetlands...



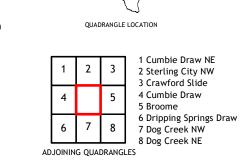
LA

Grid Zone Designation



CONTOUR INTERVAL 20 FEET NORTH AMERICAN VERTICAL DATUM OF 1988

This map was produced to conform with the National Geospatial Program US Topo Product Standard.



ROAD CLASSIFICATION

US Route

Secondary Hwy

Interstate Route

Ramp

Local Connector —

State Route

Local Road

4WD