




..FWS National Wetlands Inventory Not Available

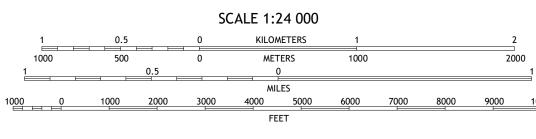
Produced by the United States Geological Survey

Boundaries...



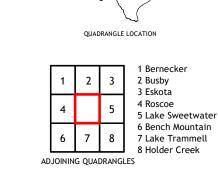
LA

Grid Zone Designation 14S



CONTOUR INTERVAL 20 FEET NORTH AMERICAN VERTICAL DATUM OF 1988

This map was produced to conform with the National Geospatial Program US Topo Product Standard.



ROAD CLASSIFICATION

Local Road

State Route

4WD