

Produced by the United States Geological Survey

This map is not a legal document. Boundaries may be generalized for this map scale. Private lands within government reservations may not be shown. Obtain permission before

...Multiple sources;

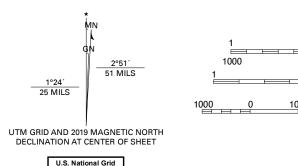
North American Datum of 1983 (NAD83) World Geodetic System of 1984 (WGS84). Projection and 1 000-meter grid:Universal Transverse Mercator, Zone 14R

entering private lands.

Hydrography..... Contours....

Imagery.... Roads..... Names.....

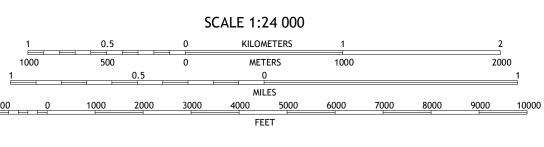
Boundaries...

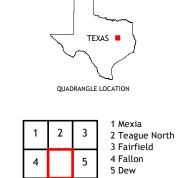


QA

QV

Grid Zone Designation 14R





ADJOINING QUADRANGLES

6 Box Church 7 Farrar 8 Donie

