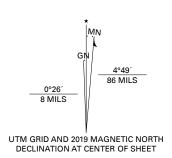


Produced by the United States Geological Survey

Imagery.... Roads..... Names.....

Boundaries...

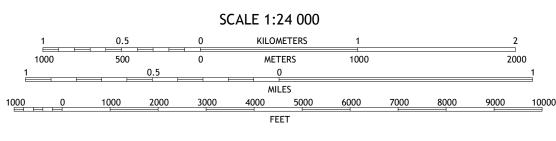


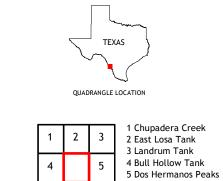
U.S. National Grid 100,000 - m Square ID

MS

MR

Grid Zone Designation 14R





ADJOINING QUADRANGLES

6 Big Apache Hill 7 Pinto Creek

