


11

12

10


-97.8750°

 28.6250°

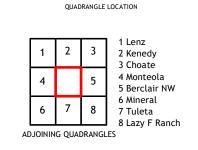


PS

Grid Zone Designatio 14R



This map was produced to conform with the National Geospatial Program US Topo Product Standard.



21

 $^622^{000m}E$

_ -97.7500° 28.6250°