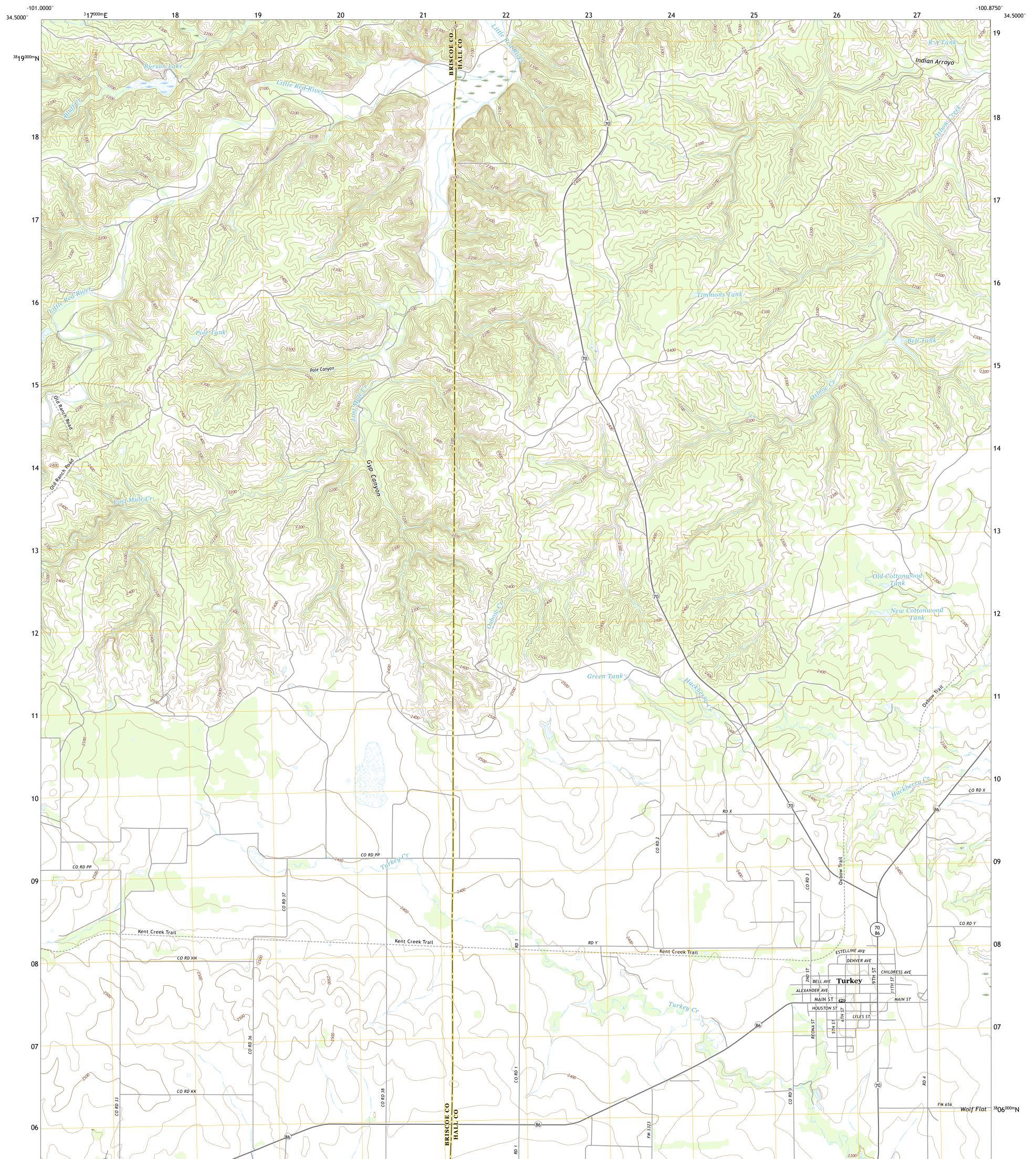



U.S. DEPARTMENT OF THE INTERIOR U.S. GEOLOGICAL SURVEY




TURKEY QUADRANGLE TEXAS 7.5-MINUTE SERIES





Produced by the United States Geological Survey North American Datum of 1983 (NAD83) World Geodetic System of 1984 (WGS84). Projection and 1 000-meter grid:Universal Transverse Mercator, Zone 14S This map is not a legal document. Boundaries may be generalized for this map scale. Private lands within government reservations may not be shown. Obtain permission before entering private lands.

.....NAIP, October 2016 - November 2016 U.S. Census Bureau, 2015 - 2018GNIS, 2000 - 2018National Hydrography Dataset, 2002 - 2018National Elevation Dataset, 2007Multiple sources; see metadata file 2016 - 2017 Imagery.... Roads..... Names..... Hydrography..... Contours..... Boundaries...... Wetlands... ..FWS National Wetlands Inventory 1977 - 2005



NSN. 7 6 4 3 0 1 6 3 9 8 6 8 6 NGA REF NO. US GSX24 K 4 5 9 4 8

State Route