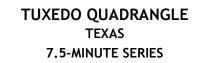
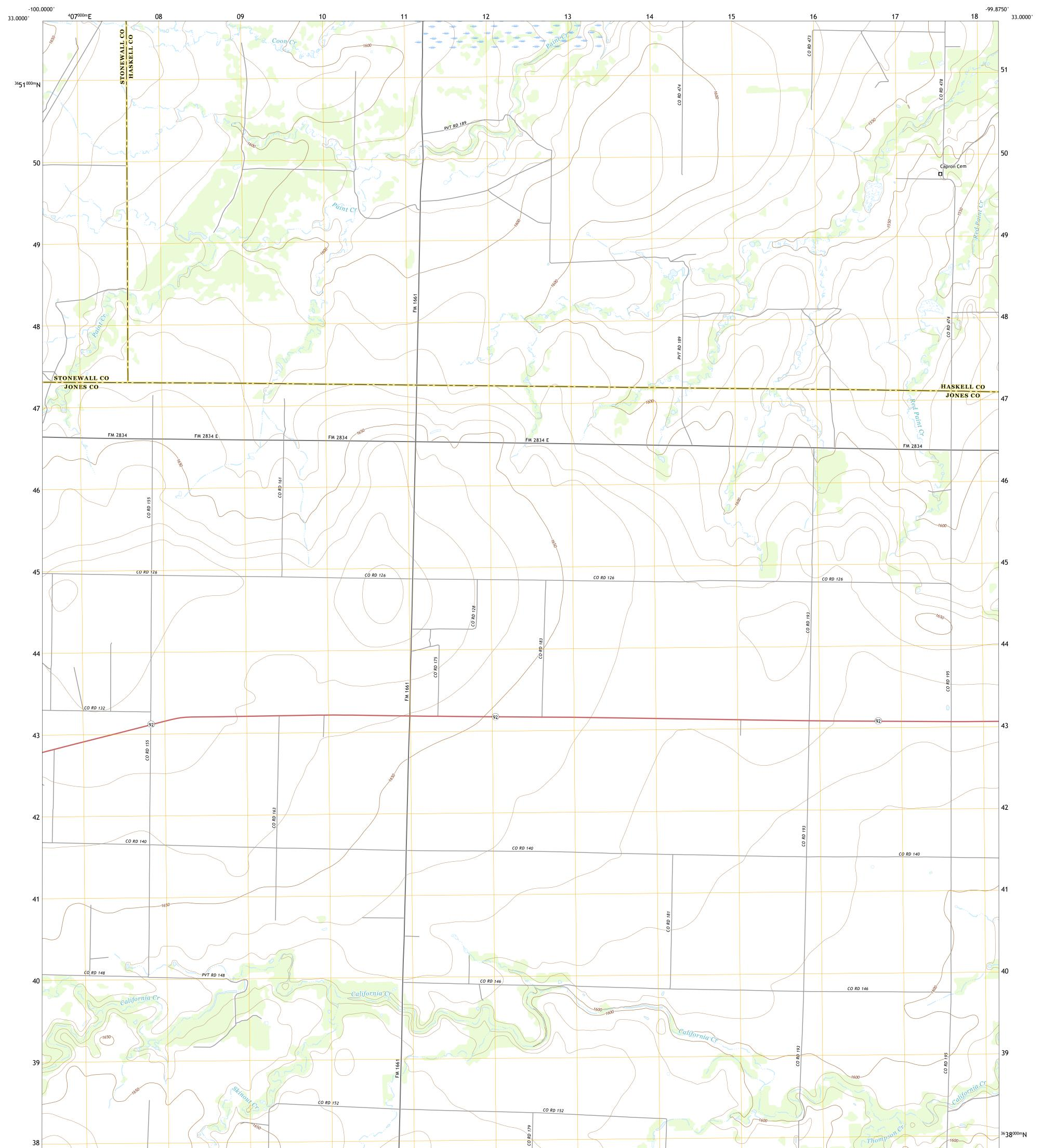


U.S. DEPARTMENT OF THE INTERIOR U.S. GEOLOGICAL SURVEY










Produced by the United States Geological Survey North American Datum of 1983 (NAD83) World Geodetic System of 1984 (WGS84). Projection and 1 000-meter grid:Universal Transverse Mercator, Zone 14S This map is not a legal document. Boundaries may be generalized for this map scale. Private lands within government reservations may not be shown. Obtain permission before entering private lands.

.....NAIP, October 2016 - November 2016 U.S. Census Bureau, 2015 - 2018GNIS, 1979National Hydrography Dataset, 2002 - 2018National Elevation Dataset, 2005Multiple sources; see metadata file 2016 - 2017 Imagery.... Roads..... Names..... Hydrography...... Contours..... Boundaries... ..FWS National Wetlands Inventory Not Available Wetlands...



NSN. 7 6 4 3 0 1 6 3 9 8 7 0 0 NGA REF NO. US GSX 2 4 K 4 6 0 5 3
