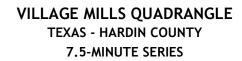
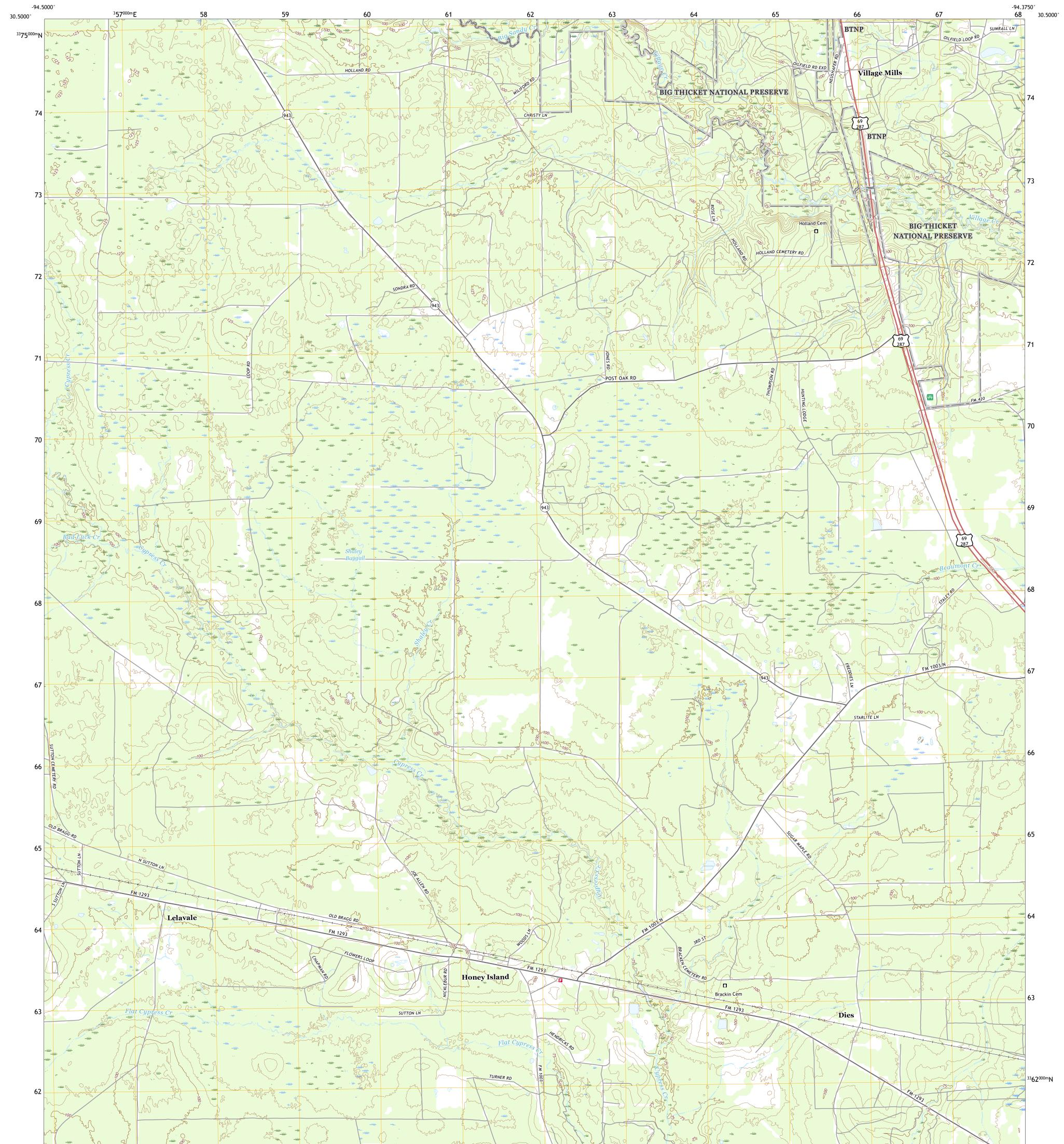


## U.S. DEPARTMENT OF THE INTERIOR U.S. GEOLOGICAL SURVEY



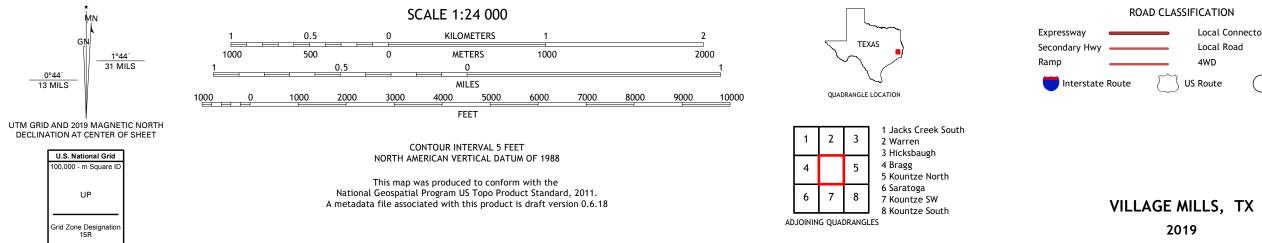






Produced by the United States Geological Survey North American Datum of 1983 (NAD83) World Geodetic System of 1984 (WGS84). Projection and 1 000-meter grid:Universal Transverse Mercator, Zone 15R This map is not a legal document. Boundaries may be generalized for this map scale. Private lands within government reservations may not be shown. Obtain permission before entering private lands.

......NAIP, September 2016 - November 2016 U.S. Census Bureau, 2015 .....GNIS, 1979 - 2018 nal Hydrography Dataset, 2003 - 2018 ..National Elevation Dataset, 2018 see metadata file 2016 - 2017 Imagery... Roads..... Names..... .....National Hydrography Dataset, 2003 -.....National Elevation Dataset, ...Multiple sources; see metadata file 2016 -Hydrography..... Contours.. Boundaries... ...FWS National Wetlands Inventory 1982 - 1993 Wetlands...



Local Connector Local Road \_\_\_\_ 4WD US Route State Route