



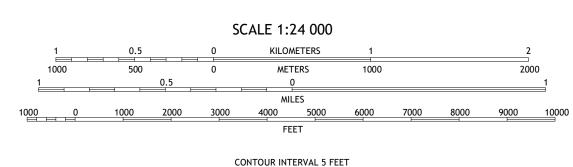
 $^{2}22^{000m}E$

-95.8750° 30.0000°



 30.0000°





NORTH AMERICAN VERTICAL DATUM OF 1988

This map was produced to conform with the National Geospatial Program US Topo Product Standard.

