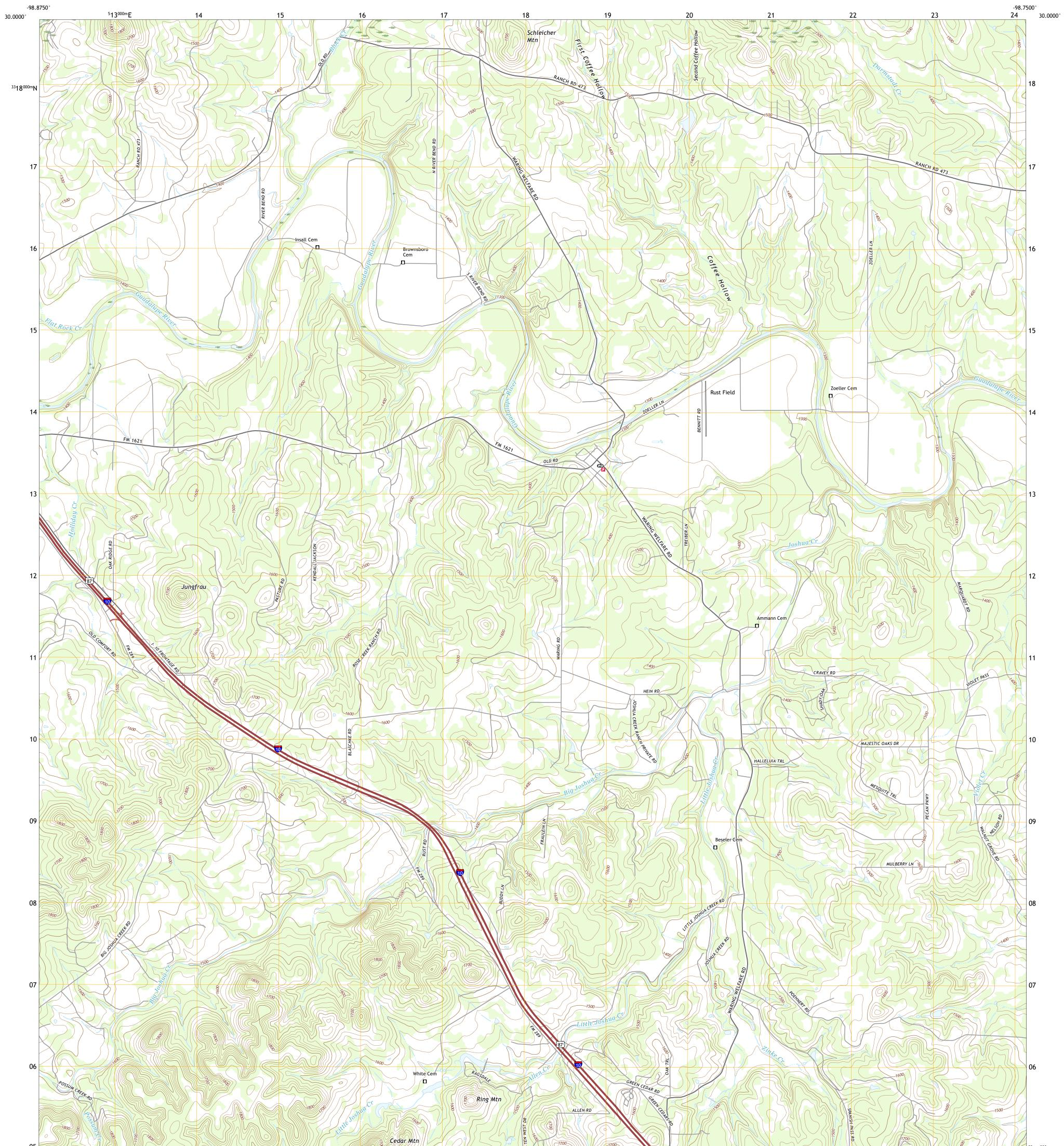
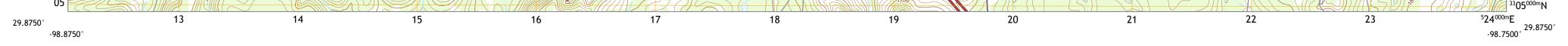


## U.S. DEPARTMENT OF THE INTERIOR U.S. GEOLOGICAL SURVEY



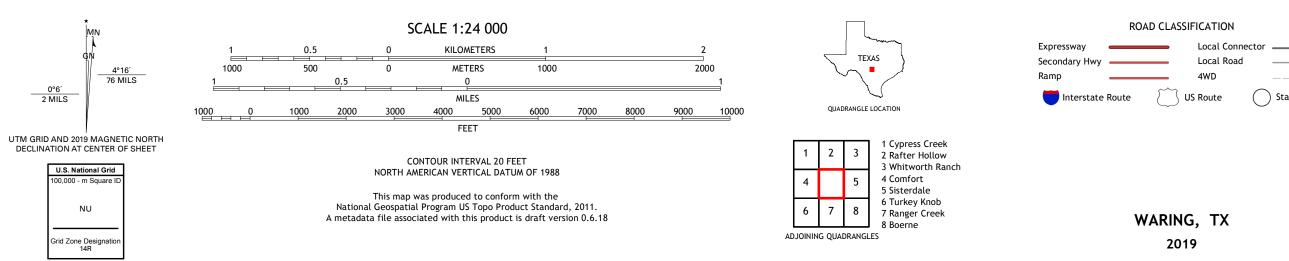
WARING QUADRANGLE TEXAS - KENDALL COUNTY 7.5-MINUTE SERIES





**Produced by the United States Geological Survey** North American Datum of 1983 (NAD83) World Geodetic System of 1984 (WGS84). Projection and 1 000-meter grid:Universal Transverse Mercator, Zone 14R This map is not a legal document. Boundaries may be generalized for this map scale. Private lands within government reservations may not be shown. Obtain permission before entering private lands.

.....NAIP, September 2016 - November 2016 U.S. Census Bureau, 2015 - 2018 .....GNIS, 1979 - 2018 .....National Hydrography Dataset, 2002 - 2018 .....National Elevation Dataset, 2003 .....Aultiple sources; see metadata file 2016 - 2017 Imagery.... Roads..... Names..... Hydrography..... Contours.... Boundaries.... 1983 Wetlands... ..FWS National Wetlands Inventory



## NSN. 7643016398797 NGA REF NO. USGSX24K47465

State Route