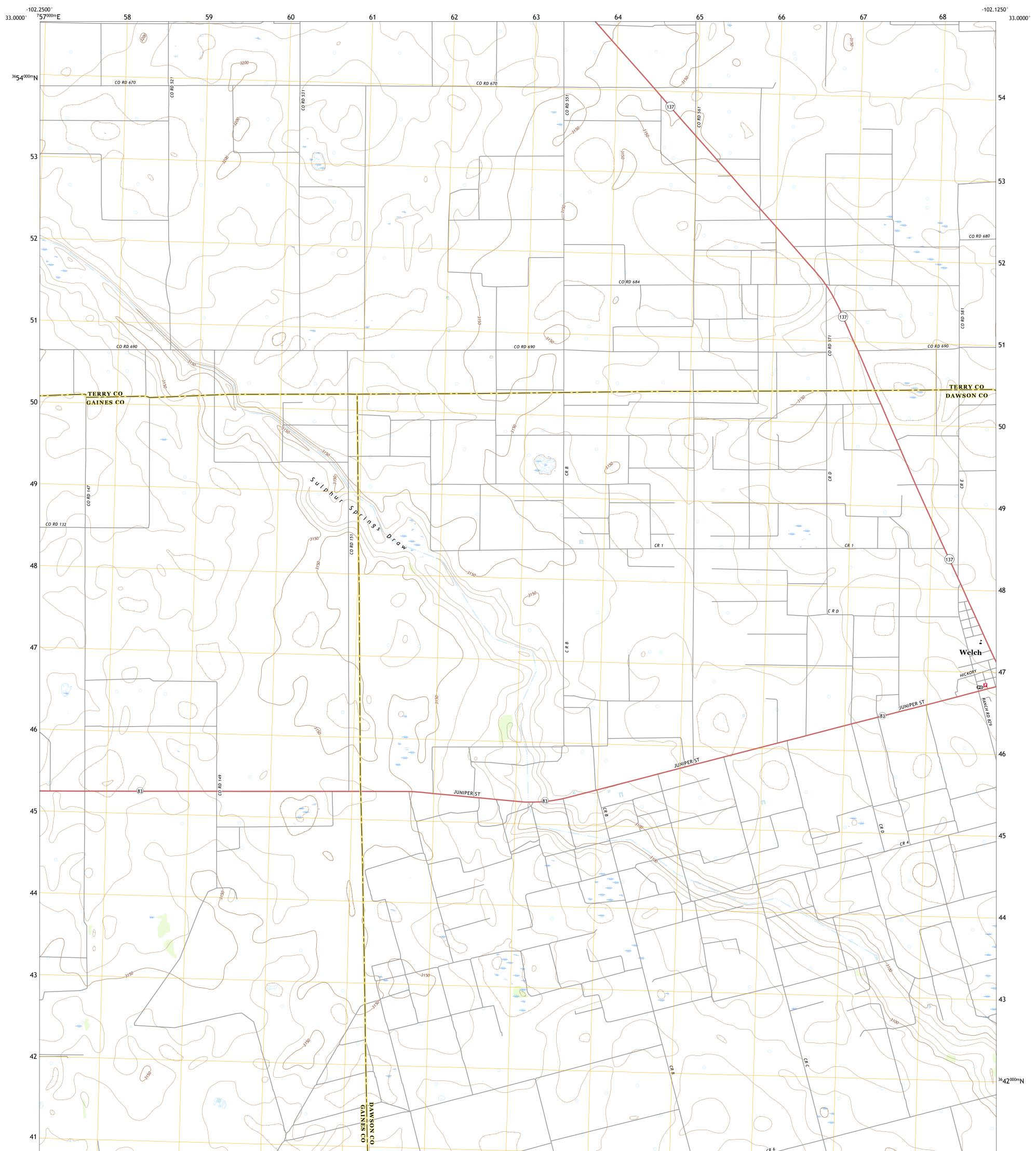
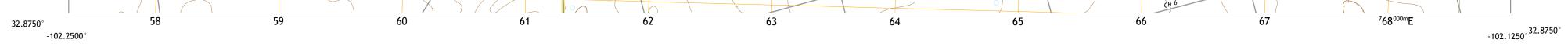


## U.S. DEPARTMENT OF THE INTERIOR U.S. GEOLOGICAL SURVEY



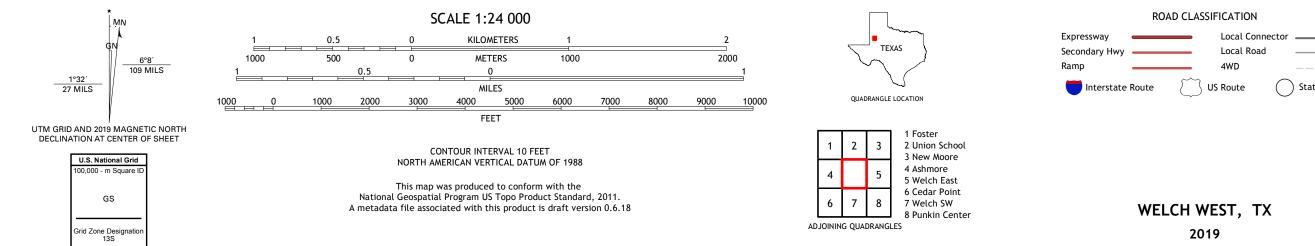
## WELCH WEST QUADRANGLE TEXAS 7.5-MINUTE SERIES





Produced by the United States Geological Survey North American Datum of 1983 (NAD83) World Geodetic System of 1984 (WGS84). Projection and 1 000-meter grid:Universal Transverse Mercator, Zone 135 This map is not a legal document. Boundaries may be generalized for this map scale. Private lands within government reservations may not be shown. Obtain permission before entering private lands.

.....NAIP, October 2016 - November 2016 U.S. Census Bureau, 2015 .....GNIS, 2013 - 2018 ......National Hydrography Dataset, 2004 - 2018 .....National Elevation Dataset, 2007 .....Multiple sources; see metadata file 2016 - 2017 Imagery... Roads..... Names..... Hydrography..... Contours.. Boundaries... ..FWS National Wetlands Inventory 1984 - 2008 Wetlands...



## NSN. 7643016398841 NGA REF NO. US GS X 24 K 4 7994

\_\_\_\_

State Route