


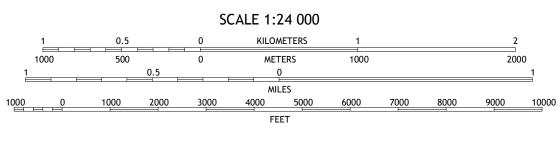
34.8750°

 $-100.2500^{\circ}$ 



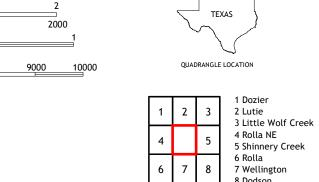
LD

Grid Zone Designation



CONTOUR INTERVAL 10 FEET NORTH AMERICAN VERTICAL DATUM OF 1988

This map was produced to conform with the National Geospatial Program US Topo Product Standard, 2011. A metadata file associated with this product is draft version 0.6.18



8 Dodson

ADJOINING QUADRANGLES

