


27

25.8750°

-97.7500°

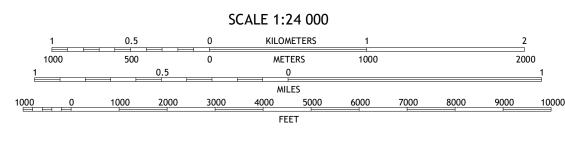
28



Grid Zone Designation
14R

29

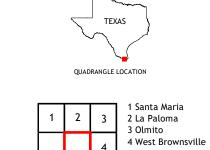
30



CONTOUR INTERVAL 5 FEET
NORTH AMERICAN VERTICAL DATUM OF 1988

This map was produced to conform with the National Geospatial Program US Topo Product Standard.

31



ADJOINING QUADRANGLES



⁶37^{000m}E



-97.6250° 25.8750°