



Produced by the United States Geological Survey

This map is not a legal document. Boundaries may be generalized for this map scale. Private lands within government reservations may not be shown. Obtain permission before

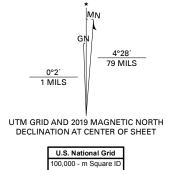
...Multiple sources;

North American Datum of 1983 (NAD83) World Geodetic System of 1984 (WGS84). Projection and 1 000-meter grid:Universal Transverse Mercator, Zone 14S

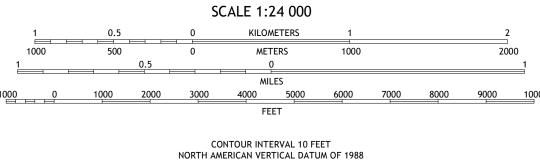
entering private lands.

Imagery.... Roads..... Names.....

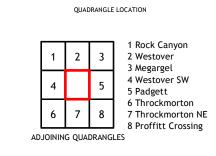
Wetlands...



Grid Zone Designation 14S



This map was produced to conform with the National Geospatial Program US Topo Product Standard, 2011. A metadata file associated with this product is draft version 0.6.18



Secondary Hwy -

Interstate Route

Ramp

Local Connector ——

State Route

Local Road

4WD

US Route