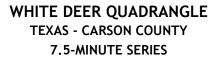
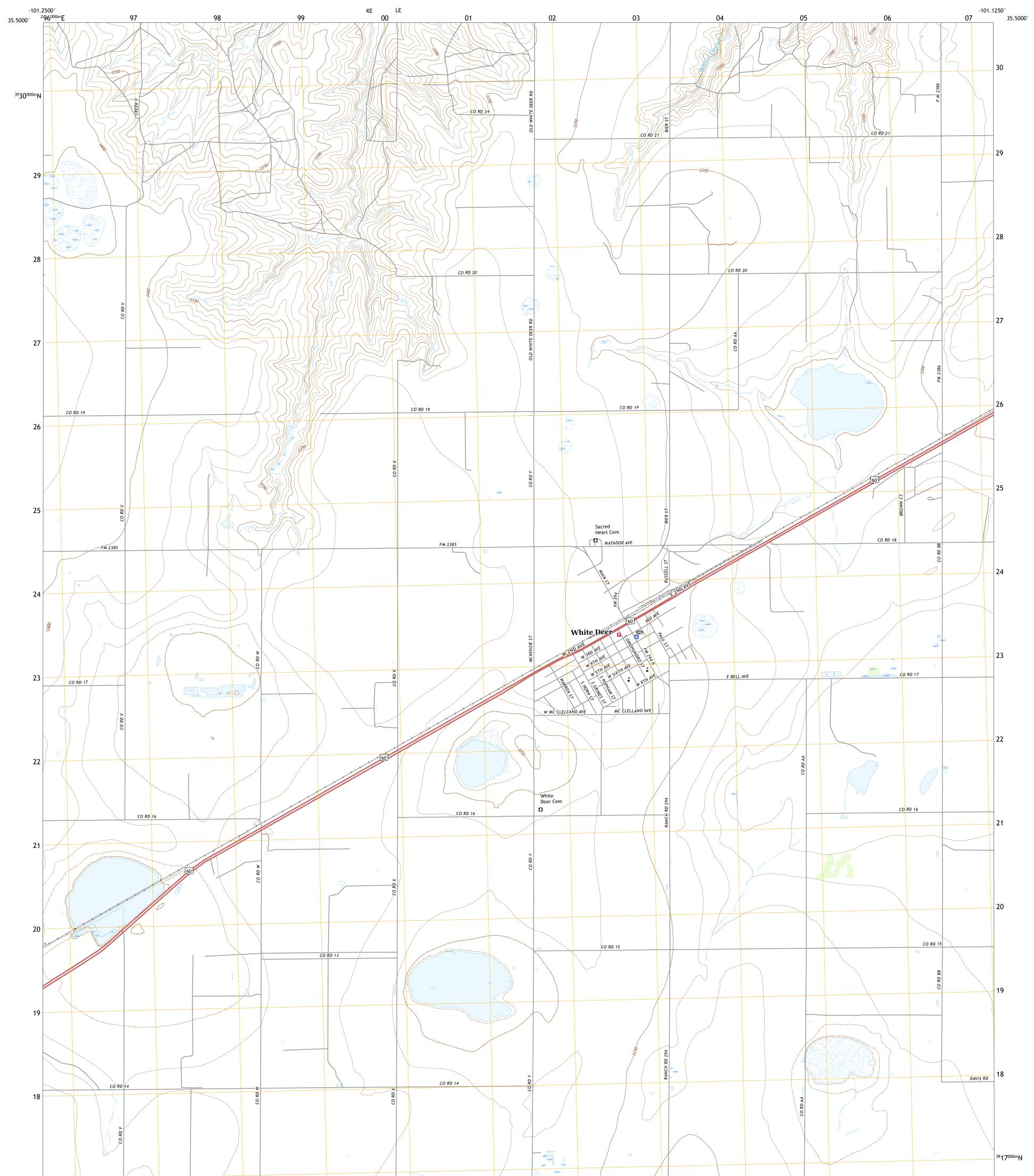


## U.S. DEPARTMENT OF THE INTERIOR U.S. GEOLOGICAL SURVEY



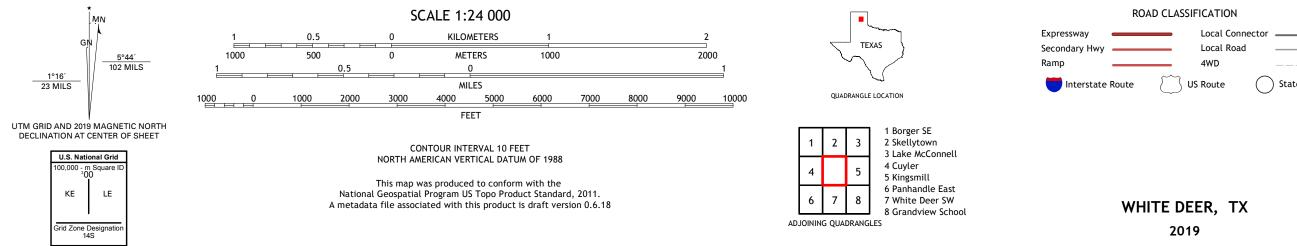






Produced by the United States Geological Survey North American Datum of 1983 (NAD83) World Geodetic System of 1984 (WGS84). Projection and 1 000-meter grid:Universal Transverse Mercator, Zone 14S This map is not a legal document. Boundaries may be generalized for this map scale. Private lands within government reservations may not be shown. Obtain permission before entering private lands.

......NAIP, September 2016 - November 2016 U.S. Census Bureau, 2015 .....GNIS, 1979 - 2018 nal Hydrography Dataset, 2002 - 2018 ..National Elevation Dataset, 2002 see metadata file 2016 - 2017 Imagery.... Roads..... Names..... Hydrography...... Contours..... .....National Hydrography Dataset, 2002 -.....National Elevation Dataset, ....Multiple sources; see metadata file 2016 -Boundaries... Wetlands... ..FWS National Wetlands Inventory 2003 - 2005



## NSN. 7643016398888 NGA REF NO. US GS X 24 K 48655

\_

State Route