
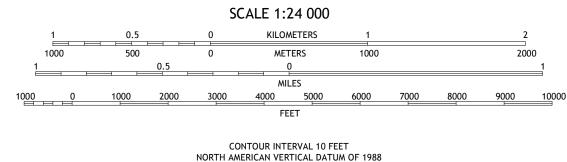


Wetlands..



QB

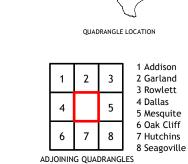
Grid Zone Designati 14S



This map was produced to conform with the

National Geospatial Program US Topo Product Standard, 2011.

A metadata file associated with this product is draft version 0.6.18



4WD

US Route

Secondary Hwy

Interstate Route

Ramp