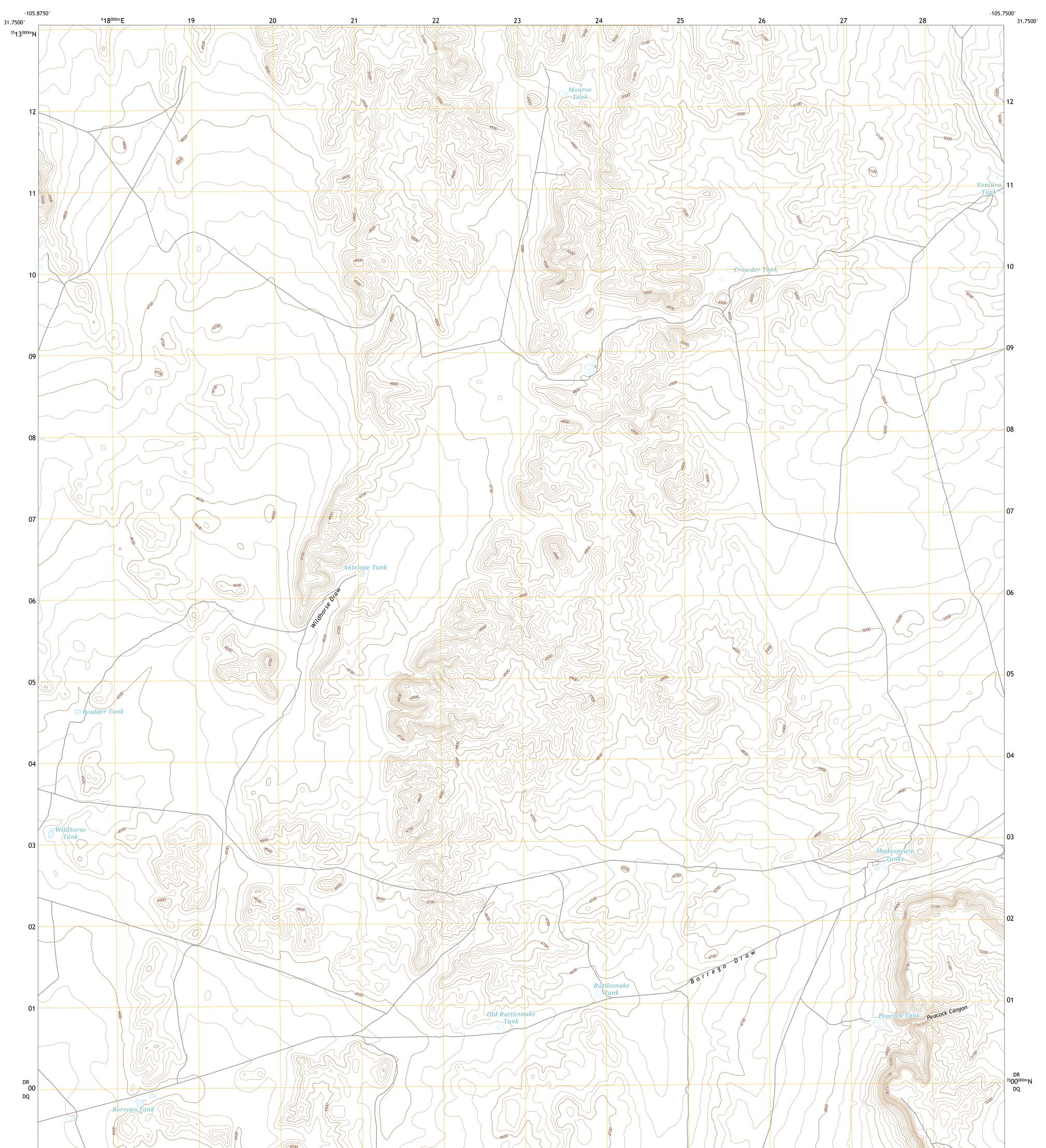



U.S. DEPARTMENT OF THE INTERIOR U.S. GEOLOGICAL SURVEY



WILDHORSE DRAW QUADRANGLE TEXAS - HUDSPETH COUNTY 7.5-MINUTE SERIES





Produced by the United States Geological Survey North American Datum of 1983 (NAD83) World Geodetic System of 1984 (WGS84). Projection and 1 000-meter grid:Universal Transverse Mercator, Zone 13R This map is not a legal document. Boundaries may be generalized for this map scale. Private lands within government reservations may not be shown. Obtain permission before entering private lands.

 Imagery......NAIP, August 2016 - November 2016

 Roads......U.S.
 Census
 Bureau, 2015

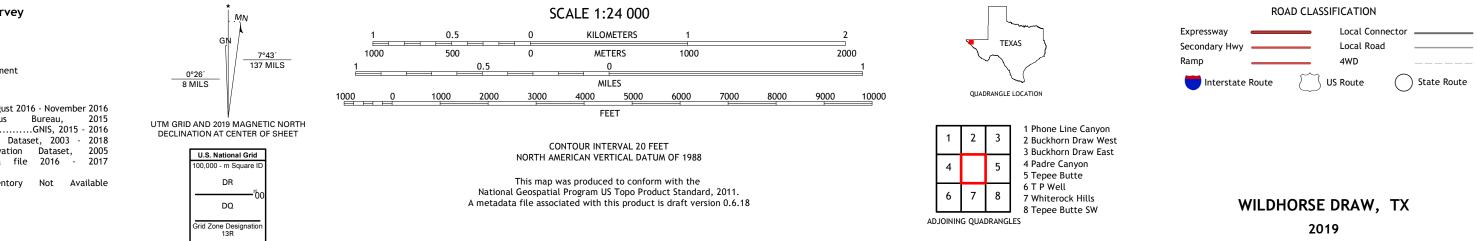
 Names......GNIS, 2015 - 2016

 Hydrography.....National
 Hydrography Dataset, 2003 - 2018

 Contours.....National
 Elevation
 Dataset, 2005

 Boundaries.....Multiple
 sources; see
 metadata
 file
 2016 - 2017

 Wetlands......FWS
 National
 Wetlands
 Inventory
 Not
 Available



NSN. 7 6 4 3 0 1 6 3 9 8 9 0 5 NGA REF NO. US GSX 2 4 K 7 2 0 6 6