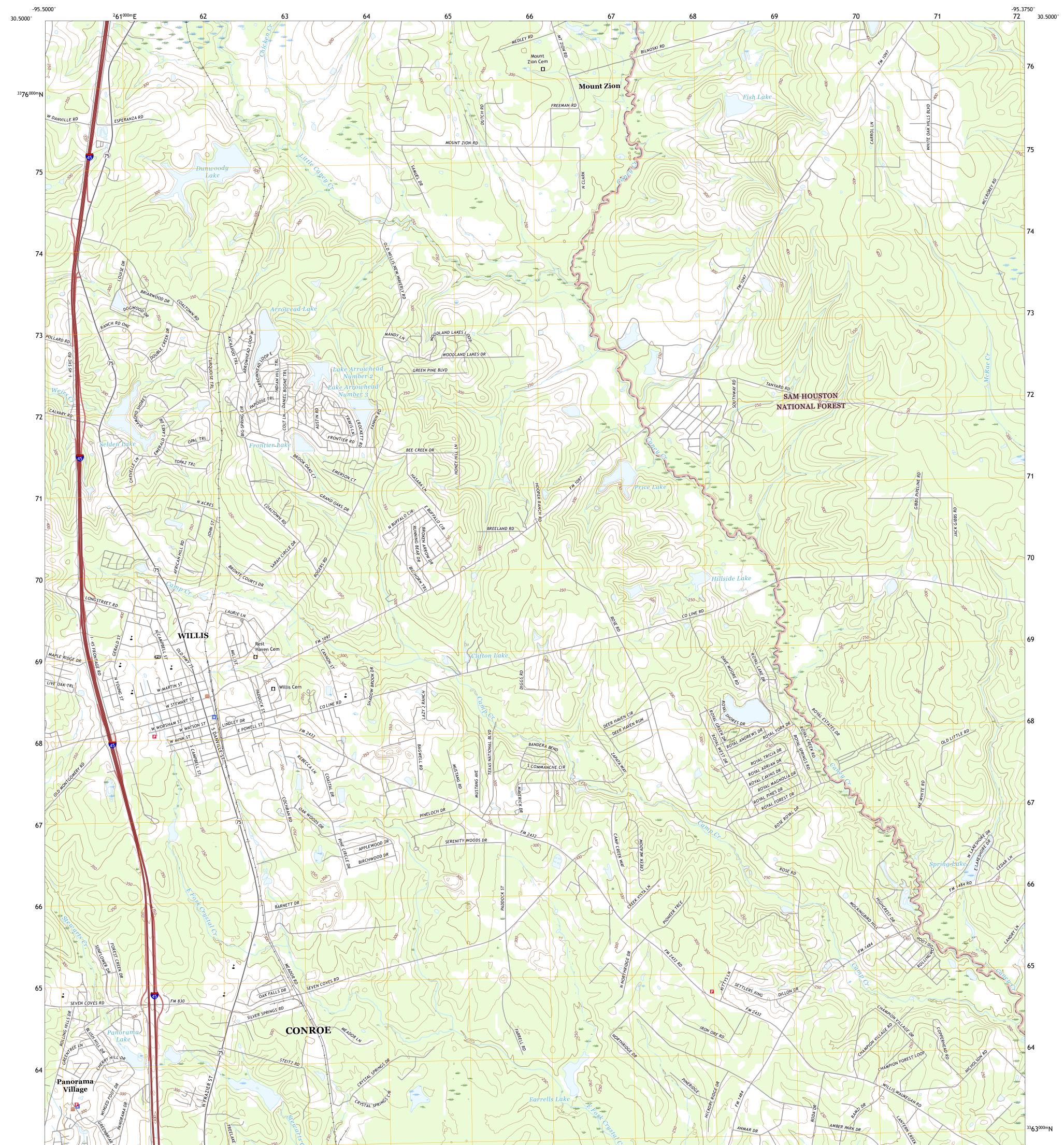


U.S. DEPARTMENT OF THE INTERIOR U.S. GEOLOGICAL SURVEY



UTSIST STRUCT

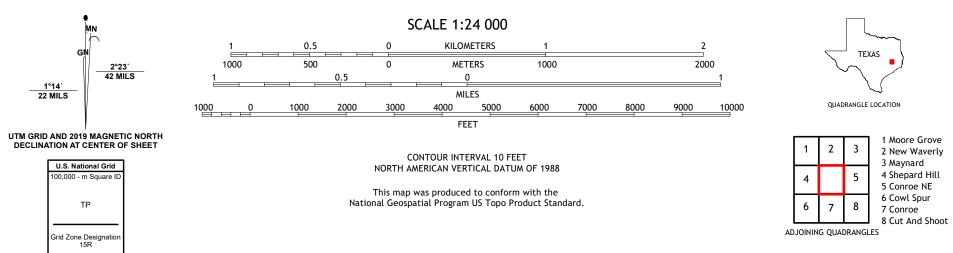
WILLIS QUADRANGLE TEXAS - MONTGOMERY COUNTY 7.5-MINUTE SERIES





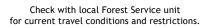
Produced by the United States Geological Survey North American Datum of 1983 (NAD83) World Geodetic System of 1984 (WGS84). Projection and 1 000-meter grid:Universal Transverse Mercator, Zone 15R This map is not a legal document. Boundaries may be generalized for this map scale. Private lands within government reservations may not be shown. Obtain permission before entering private lands.

Imagery.....NAIP, September 2016 - November 2016 Roads.....U.S. Census Bureau, 2015 Roads within US Forest Service Lands......FSTopo Data Names..... Hydrography.... Contours..... Boundaries... Wetlands.....FWS National Wetlands Inventory Not Available











3 Maynard

4 Shepard Hill

5 Conroe NE

