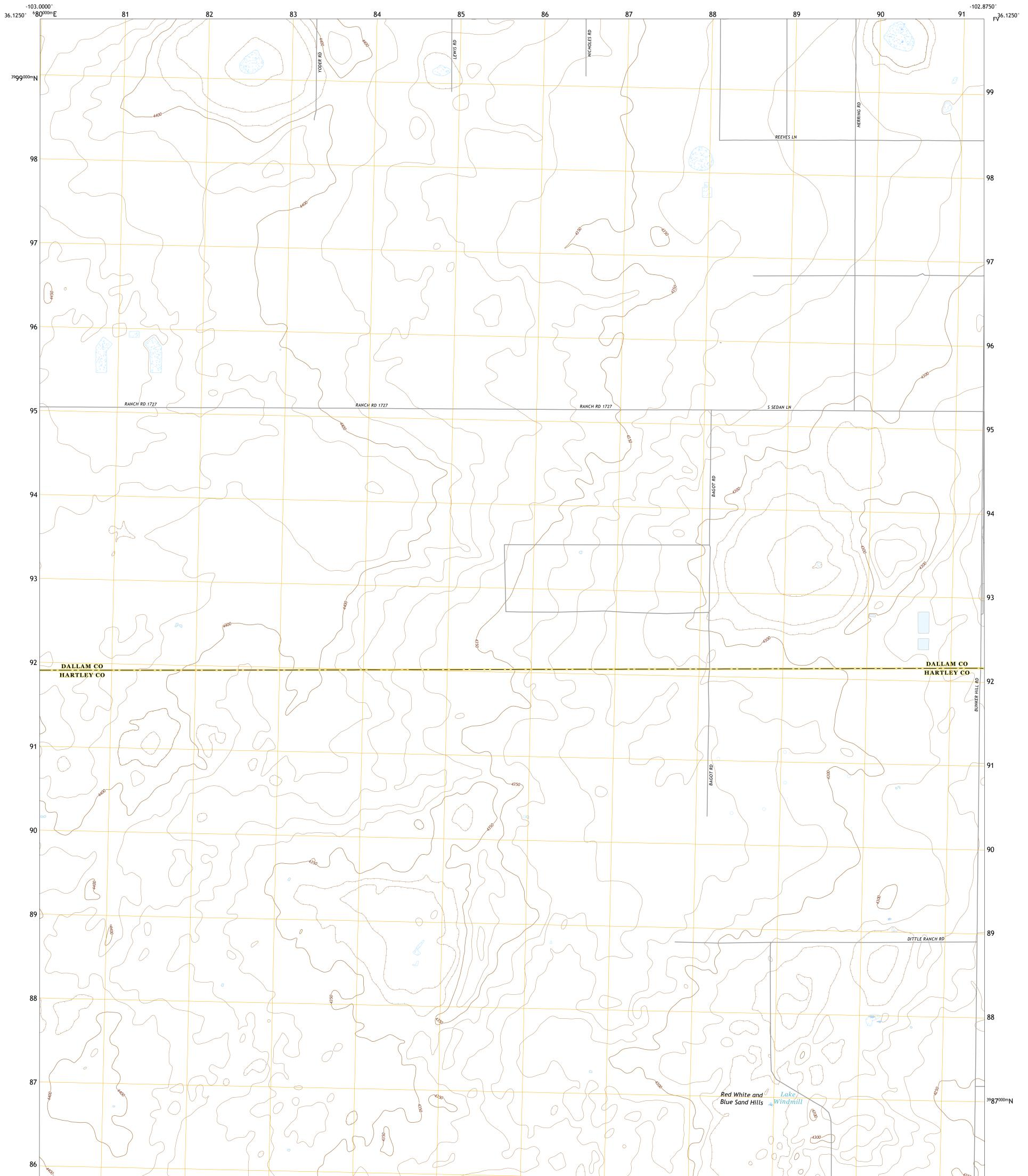
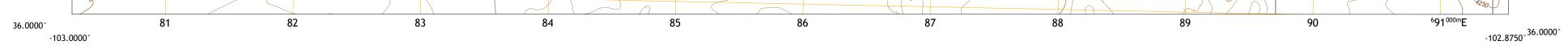




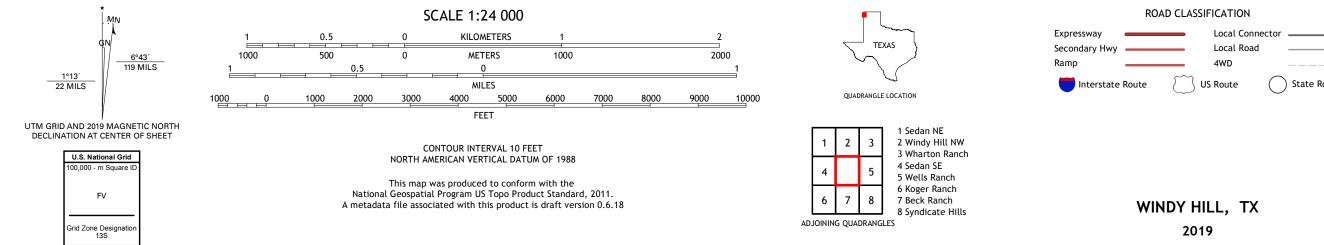
WINDY HILL QUADRANGLE TEXAS 7.5-MINUTE SERIES





Produced by the United States Geological Survey North American Datum of 1983 (NAD83) World Geodetic System of 1984 (WGS84). Projection and 1 000-meter grid:Universal Transverse Mercator, Zone 135 This map is not a legal document. Boundaries may be generalized for this map scale. Private lands within government reservations may not be shown. Obtain permission before entering private lands.

.....NAIP, September 2016 - November 2016 U.S. Census Bureau, 2015GNIS, Not AvailableNational Hydrography Dataset, 2004 - 2018National Elevation Dataset, 2002Multiple sources; see metadata file 2016 - 2017 Imagery.... Roads..... Names..... Hydrography..... Contours.... Boundaries... Wetlands... ..FWS National Wetlands Inventory 2003 - 2005



NSN. 7 6 4 3 0 1 6 3 9 8 9 4 0 NGA REF NO. US GS X 2 4 K 4 9 4 3 4

State Route