


entering private lands.

Hydrography.....

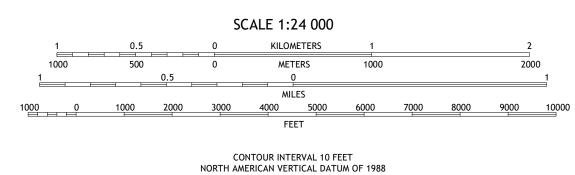
Imagery.... Roads..... Names.....

Boundaries....

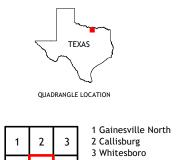


PC

Grid Zone Designation 14S



This map was produced to conform with the National Geospatial Program US Topo Product Standard.



ADJOINING QUADRANGLES

4 Gainesville South 5 Collinsville

7 Mountain Springs 8 Pilot Point

6 Valley View



