

475^{000m}E

-99.2500° 28.6250°

..FWS National Wetlands Inventory Not Available


Produced by the United States Geological Survey

North American Datum of 1983 (NAD83) World Geodetic System of 1984 (WGS84). Projection and 1 000-meter grid:Universal Transverse Mercator, Zone 14R

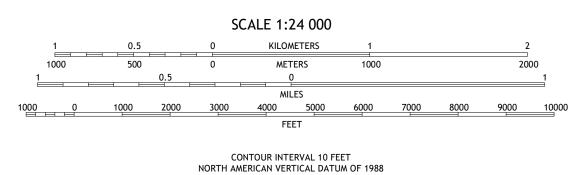
Wetlands...

28.6250°

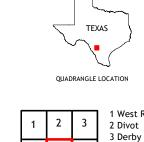
-99.3750°



Grid Zone Designation



This map was produced to conform with the National Geospatial Program US Topo Product Standard.



74

73

Ramp