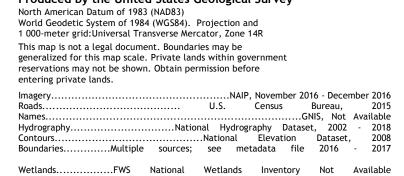



This map was produced to conform with the National Geospatial Program US Topo Product Standard, 2011. A metadata file associated with this product is draft version 0.6.18



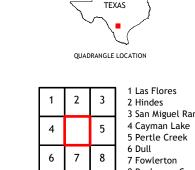
28.5000°

-98.8750°



NS

Grid Zone Designatio 14R



ADJOINING QUADRANGLES

8 Rockaway Creek

ZELLA, TX

2019