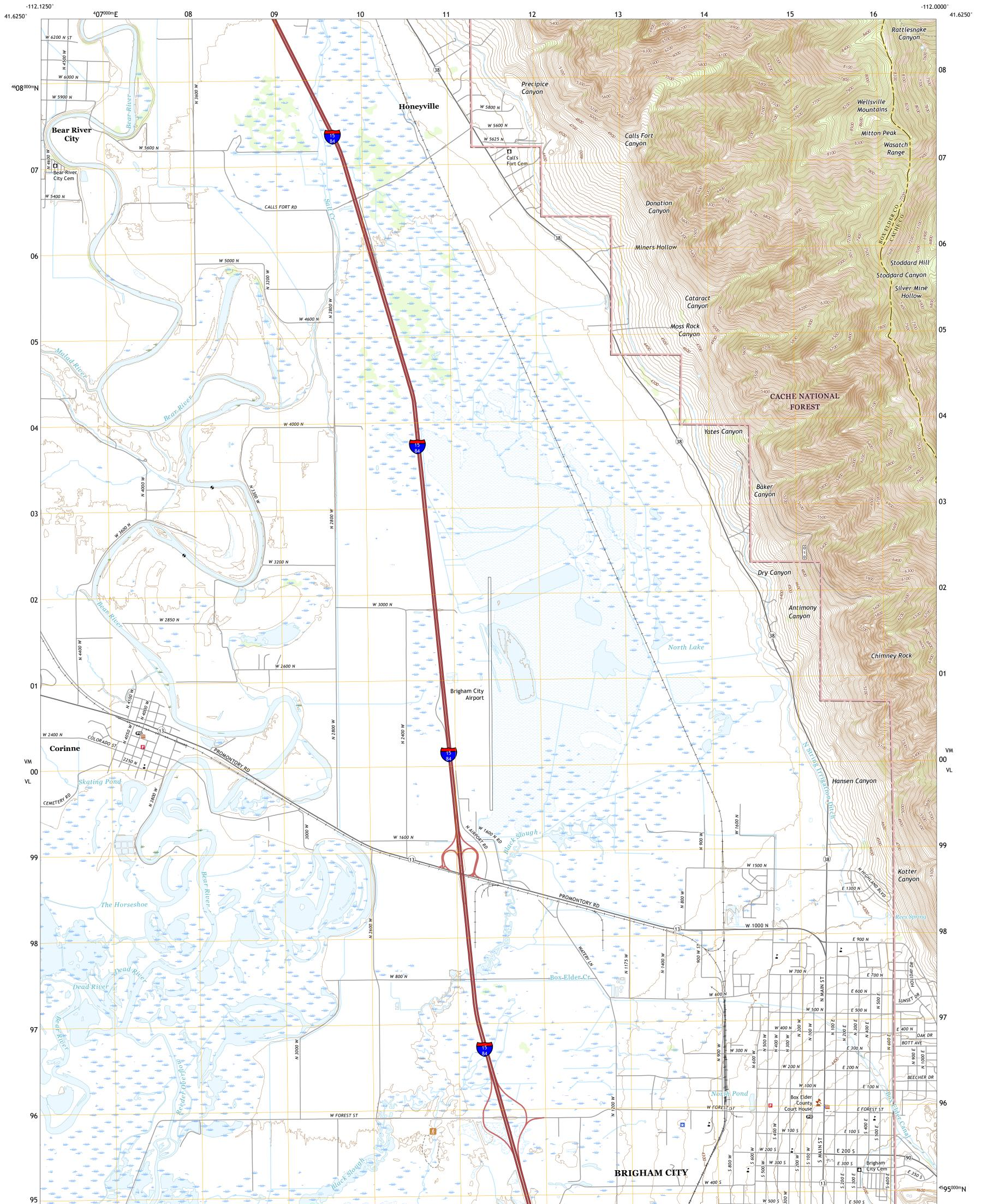


U.S. DEPARTMENT OF THE INTERIOR U.S. GEOLOGICAL SURVEY



UIS


BRIGHAM CITY QUADRANGLE UTAH 7.5-MINUTE SERIES

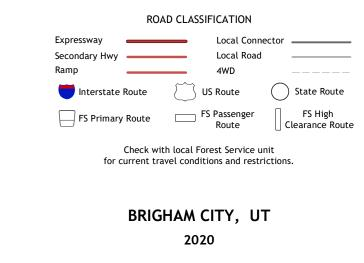




Produced by the United States Geological Survey North American Datum of 1983 (NAD83) World Geodetic System of 1984 (WGS84). Projection and 1 000-meter grid:Universal Transverse Mercator, Zone 12T This map is not a legal document. Boundaries may be generalized for this map scale. Private lands within government reservations may not be shown. Obtain permission before entering private lands.

.....NAIP, July 2016 - October 2016 Imagery.... Roads.....





1 Tremonton

2 Honeyville

3 Wellsville 4 Bear River City

7 Willard

8 Mantua

5 Mount Pisgah

6 Whistler Canal

NSN. 7643016399151 NGA REF NO. US GS X 24 K 54 56