


39°30'

## 111°22'30"

468



469 1 680 000 FEET

470


<u>0° 12′</u> 4 MILS

٧J

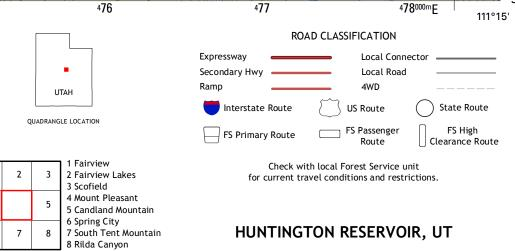
Grid Zone Designati 12S

This map is not a legal document. Boundaries may be generalized for this map scale. Private lands within government reservations may not be shown. Obtain permission before entering private lands.

| ImageryNAIP, October 2014                                 |  |
|---|--|
| Roads U.S. Census Bureau, 2015 - 2016                     |  |
| Roads within US Forest Service LandsFSTopo Data           |  |
| with limited Forest Service updates, 2012 - 2016          |  |
| NamesGNIS, 2016   |  |
| HydrographyNational Hydrography Dataset, 2014             |  |
| ContoursNational Elevation Dataset, 2002                  |  |
| BoundariesMultiple sources; see metadata file 1972 - 2016 |  |
| Public Land Survey SystemBLM, 2016                        |  |
| WetlandsFWS National Wetlands Inventory 1977 - 2014       |  |



This map was produced to conform with the National Geospatial Program US Topo Product Standard, 2011. A metadata file associated with this product is draft version 0.6.19



6

ADJOINING QUADRANGLES

2017

NSN. 7643016399642 NGA REF NO. US GSX24K76522