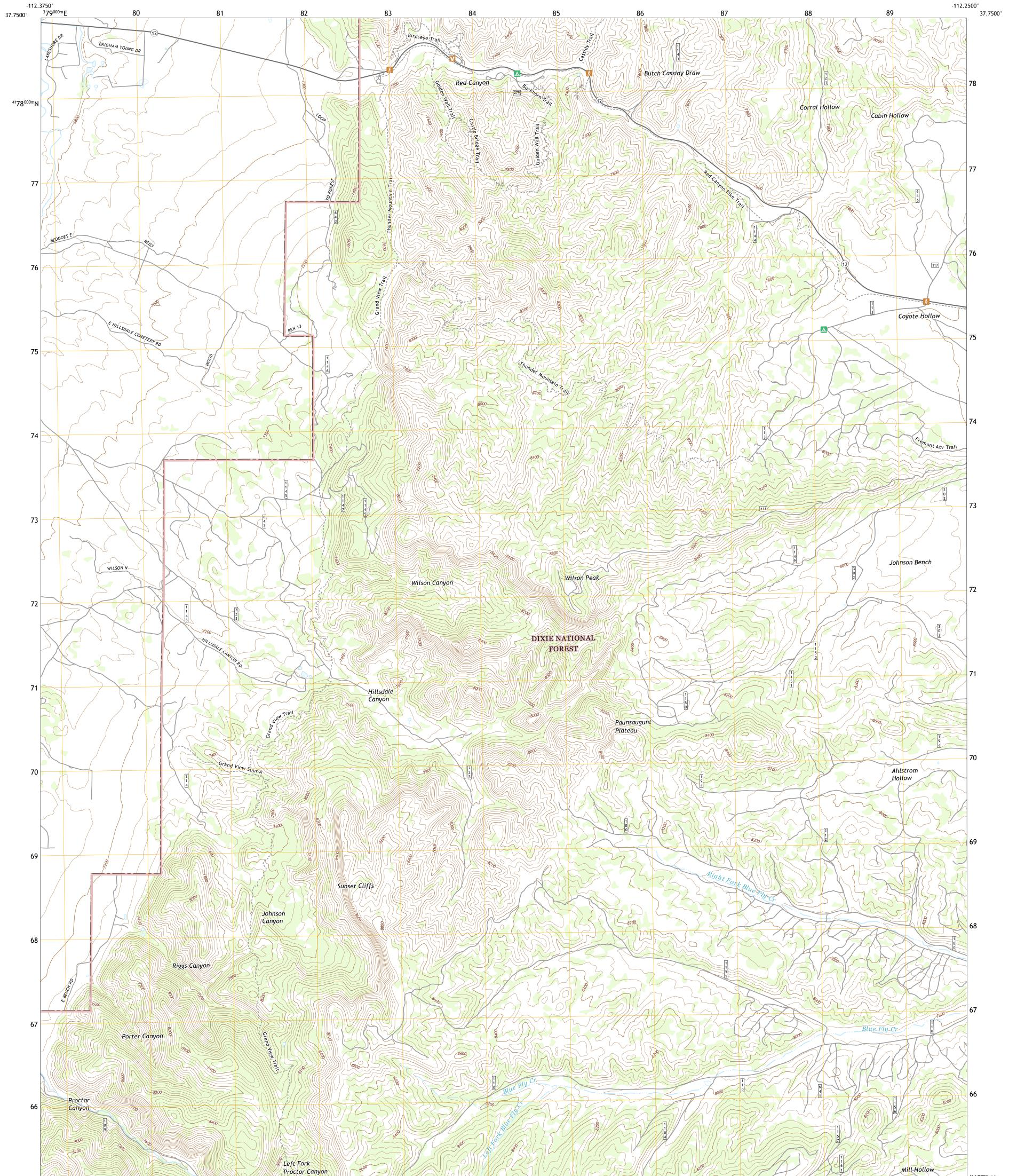


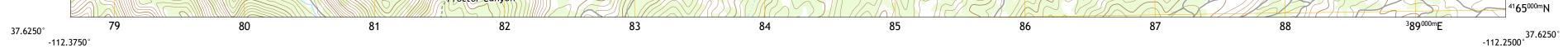
U.S. DEPARTMENT OF THE INTERIOR U.S. GEOLOGICAL SURVEY



UTS STORE


WILSON PEAK QUADRANGLE UTAH - GARFIELD COUNTY 7.5-MINUTE SERIES

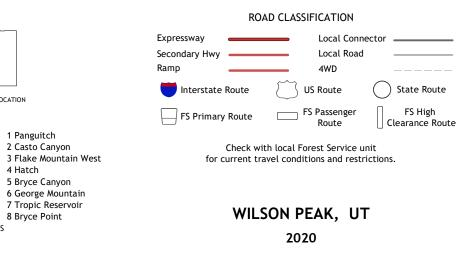




Produced by the United States Geological Survey North American Datum of 1983 (NAD83) World Geodetic System of 1984 (WGS84). Projection and 1 000-meter grid:Universal Transverse Mercator, Zone 12S This map is not a legal document. Boundaries may be generalized for this map scale. Private lands within government reservations may not be shown. Obtain permission before entering private lands.

```
Imagery......NAIP, July 2016 - October 2016
Roads......U.S. Census Bureau, 2016
Roads within US Forest Service Lands.......FSTopo Data
with limited Forest Service updates, 2013 - 2016
Names......GNIS, 1979 - 2019
Hydrography......Sational Hydrography Dataset, 2002 - 2019
Contours.....Multiple sources; see metadata file 2017 - 2018
Public Land Survey System......BLM, 2019
Wetlands.....BLM, 2019
```





NSN. 7643016400461