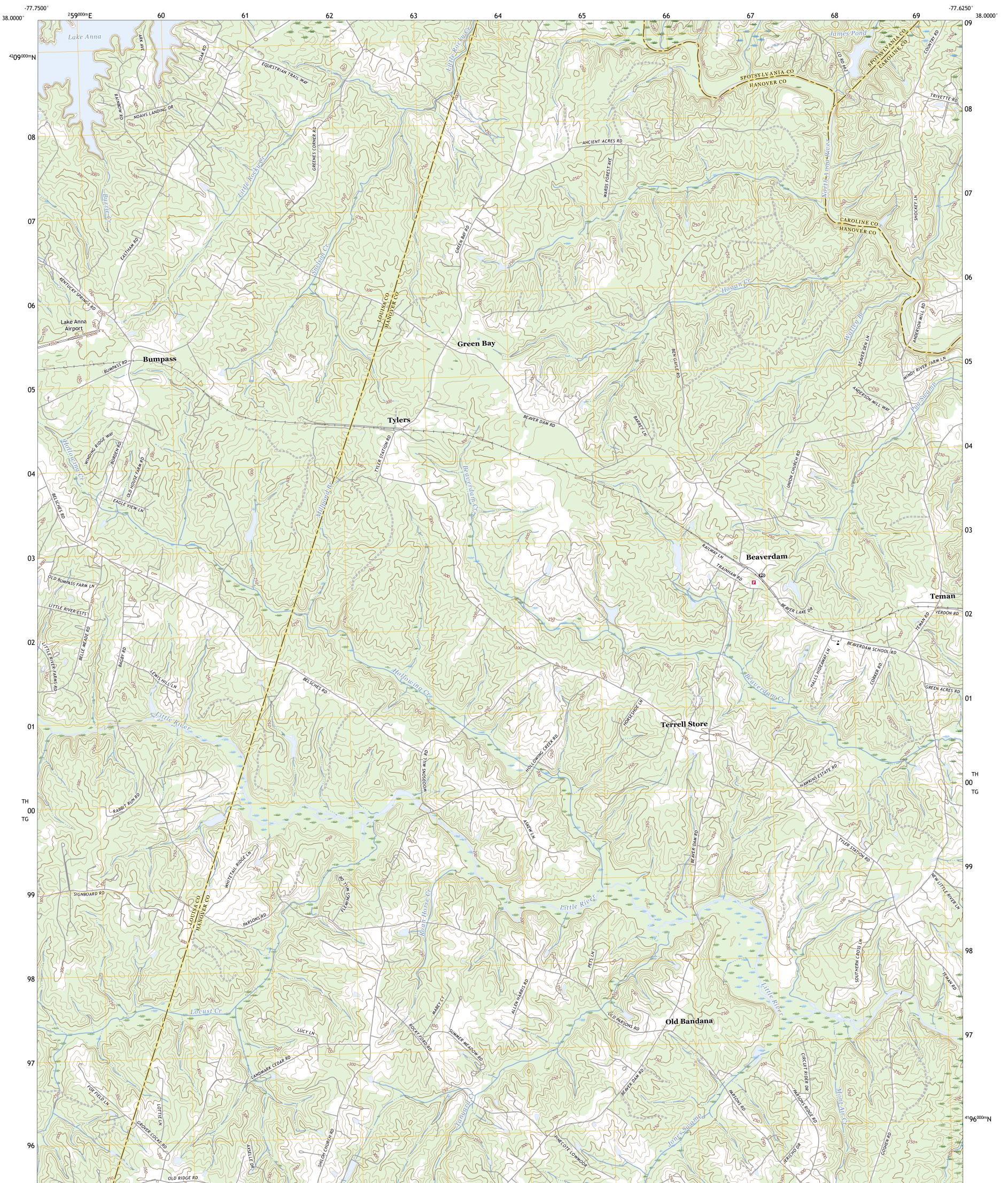


## U.S. DEPARTMENT OF THE INTERIOR U.S. GEOLOGICAL SURVEY




BEAVERDAM QUADRANGLE VIRGINIA 7.5-MINUTE SERIES



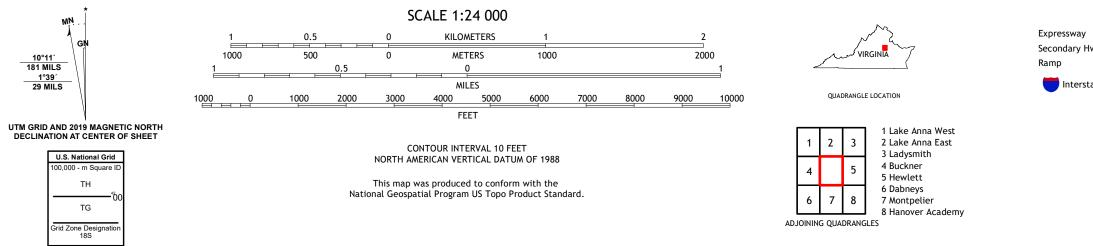


Produced by the United States Geological Survey North American Datum of 1983 (NAD83) World Geodetic System of 1984 (WGS84). Projection and 1 000-meter grid:Universal Transverse Mercator, Zone 185 This map is not a legal document. Boundaries may be generalized for this map scale. Private lands within government reservations may not be shown. Obtain permission before entering private lands.



MN

10°11′ 181 MILS 1°39′ 29 MILS



ROAD CLASSIFICATION Local Connector Local Road Secondary Hwy 🗕 \_\_\_\_\_ 4WD \_\_\_\_\_ US Route State Route 🛑 Interstate Route

> BEAVERDAM, VA 2022

NSN. 7643016400525 NGAREF NO.USGSX24K2956