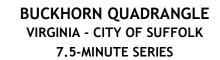
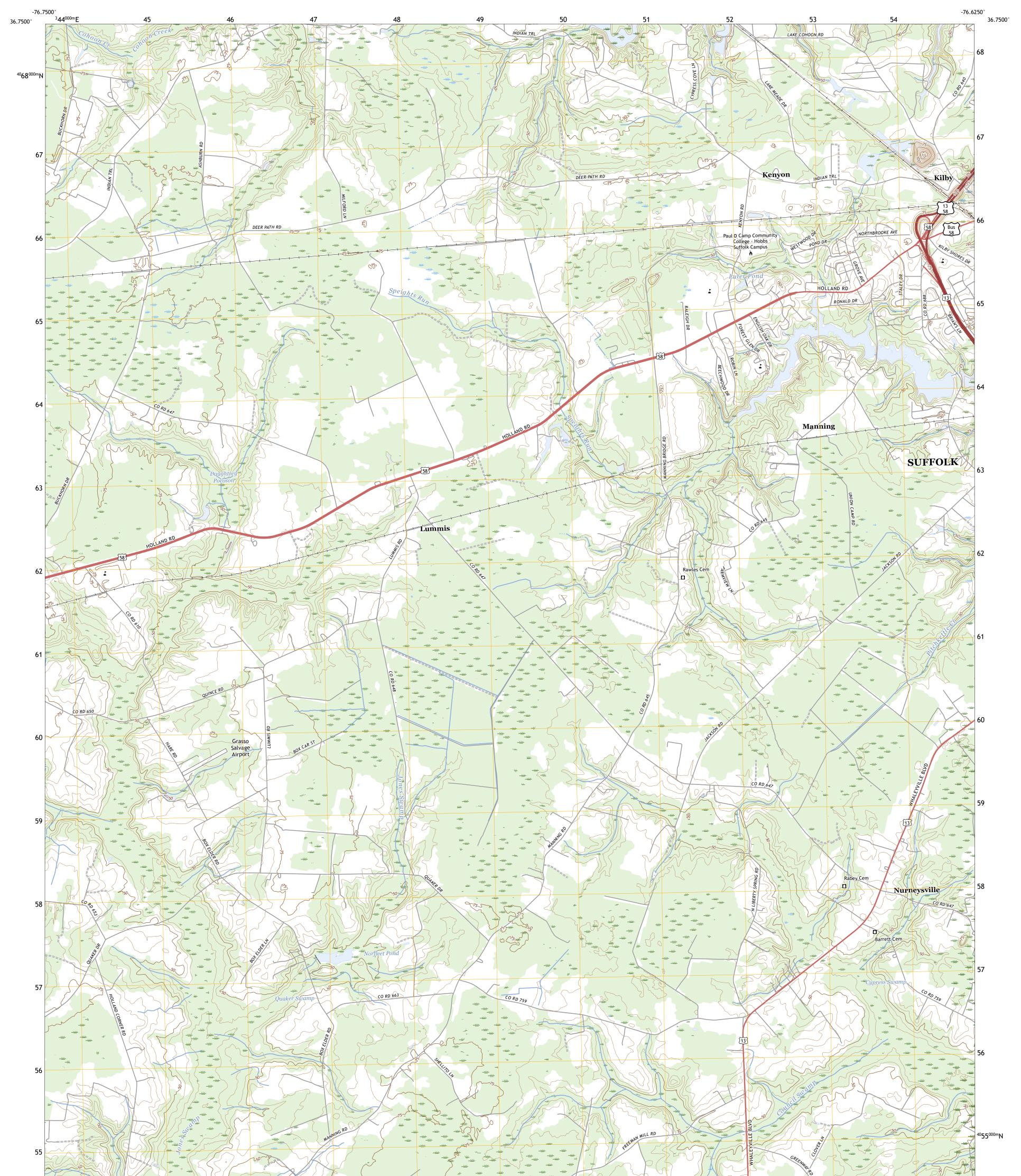


U.S. DEPARTMENT OF THE INTERIOR U.S. GEOLOGICAL SURVEY









Produced by the United States Geological Survey North American Datum of 1983 (NAD83) World Geodetic System of 1984 (WGS84). Projection and 1 000-meter grid:Universal Transverse Mercator, Zone 185 This map is not a legal document. Boundaries may be generalized for this map scale. Private lands within government reservations may not be shown. Obtain permission before entering private lands.

Imagery.... Roads..... Names..... Hydrography..... Contours.... Boundaries.... ..FWS National Wetlands Inventory 1989 - 2009 Wetlands....

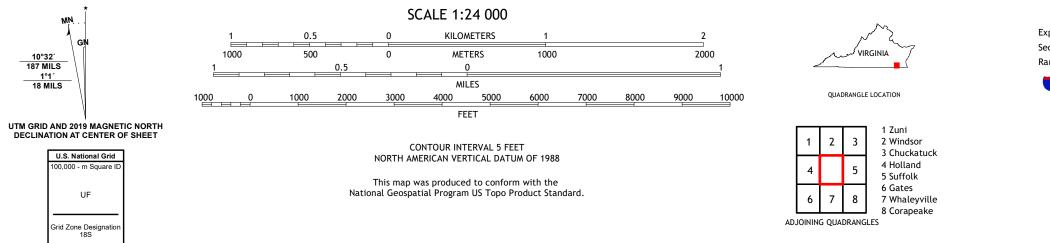
MN

10°32′ 187 MILS

1°1´ 18 MILS

GI

UF



ROAD CLASSIFICATION Local Connector Expressway Local Road Secondary Hwy 🗕 _____ Ramp 4WD _____ US Route State Route 🛑 Interstate Route

NSN. 7643016400578 NGA REF NO.U 8 G 8 X 2 4 K 5 9 2 0

