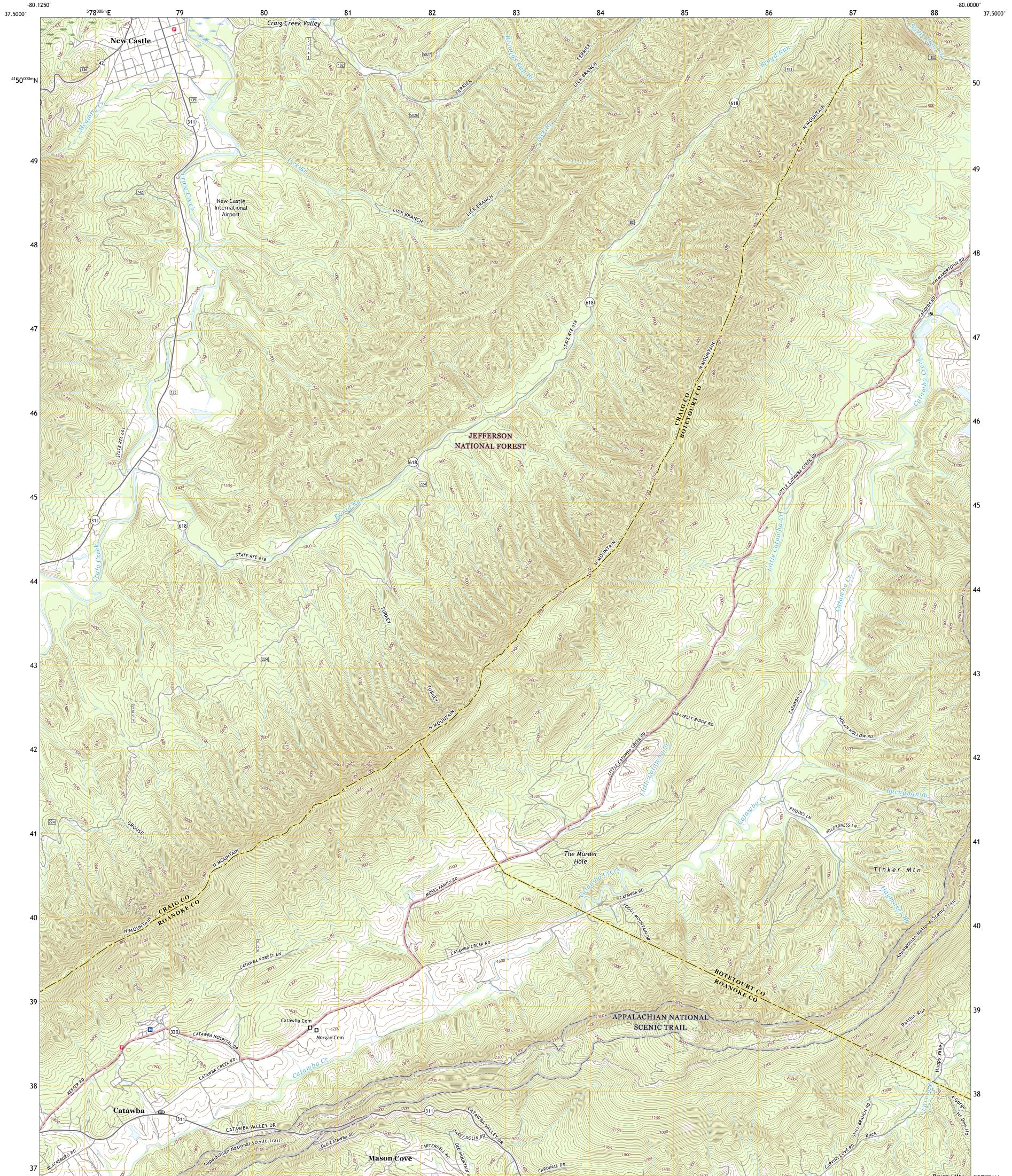
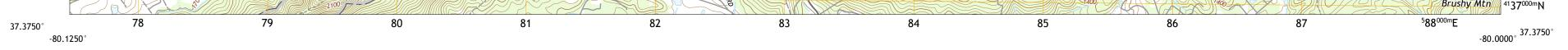


U.S. DEPARTMENT OF THE INTERIOR U.S. GEOLOGICAL SURVEY

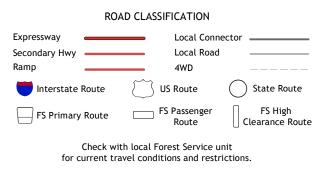


DELST SPEAKE ULS SE BYTELITO HARCO CATAWBA QUADRANGLE VIRGINIA 7.5-MINUTE SERIES





Produced by the United States Geological Survey North American Datum of 1983 (NAD83) SCALE 1:24 000 MN. World Geodetic System of 1984 (WGS84). Projection and 1 000-meter grid:Universal Transverse Mercator, Zone 175 1 0.5 0 000 500 0 KILOMETERS ĠN /IRGINIA 8°43′ 155 MILS METERS 2000 1000 1000 This map is not a legal document. Boundaries may be 0.5 generalized for this map scale. Private lands within government reservations may not be shown. Obtain permission before 0°34′ 10 MILS MILES entering private lands. 1000 v QUADRANGLE LOCATION 1000 2000 4000 5000 6000 7000 8000 9000 10000 FEET UTM GRID AND 2019 MAGNETIC NORTH DECLINATION AT CENTER OF SHEET 1 Potts Creek 1 2 3 2 New Castle CONTOUR INTERVAL 20 FEET NORTH AMERICAN VERTICAL DATUM OF 1988 3 Oriskany 5 4 Looney 5 Daleville U.S. National Grid 100,000 - m Square ID 4 This map was produced to conform with the National Geospatial Program US Topo Product Standard, 2011. A metadata file associated with this product is draft version 0.6.18 6 7 8 6 Glenvar 7 Salem NB ..FWS National Wetlands 1982 8 Roanoke Wetlands..... Inventory ADJOINING QUADRANGLES Grid Zone Designatio 17S



CATAWBA, VA

2019

