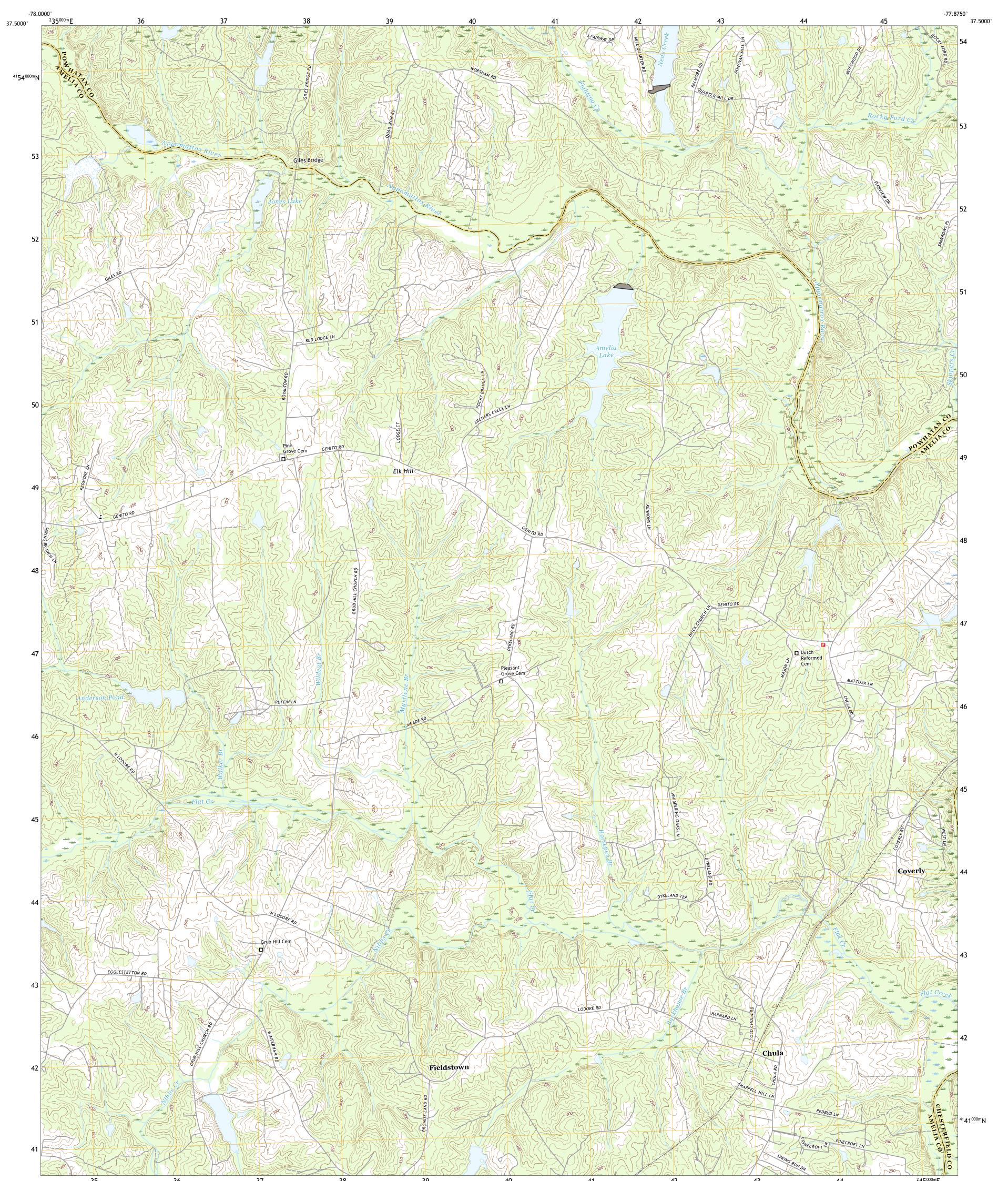
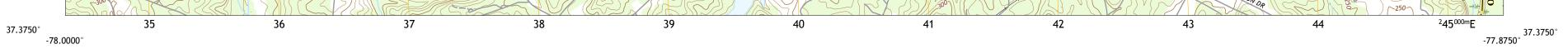


U.S. DEPARTMENT OF THE INTERIOR U.S. GEOLOGICAL SURVEY



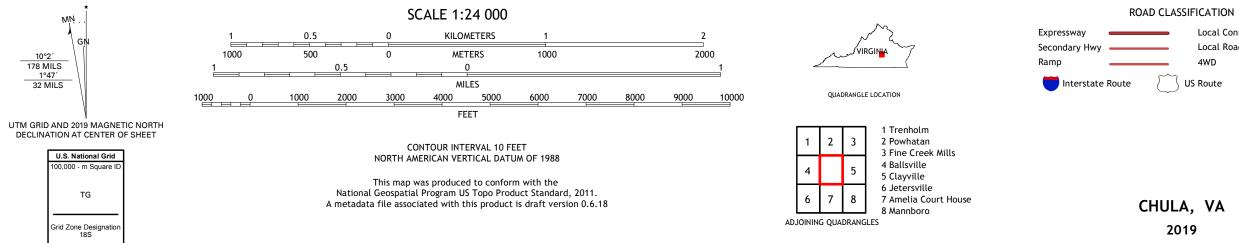
CHULA QUADRANGLE VIRGINIA 7.5-MINUTE SERIES





Produced by the United States Geological Survey North American Datum of 1983 (NAD83) World Geodetic System of 1984 (WGS84). Projection and 1 000-meter grid:Universal Transverse Mercator, Zone 17S\18S This map is not a legal document. Boundaries may be generalized for this map scale. Private lands within government reservations may not be shown. Obtain permission before entering private lands.

Imagery.... Roads..... Names..... Wetlands... ..FWS National Wetlands Inventory 1994 - 2012



Local Connector Local Road ____ US Route State Route

NSN. 7 6 4 3 0 1 6 4 0 0 6 2 0 NGA REF NO. US GS X 2 4 K 6 9 6 4 9