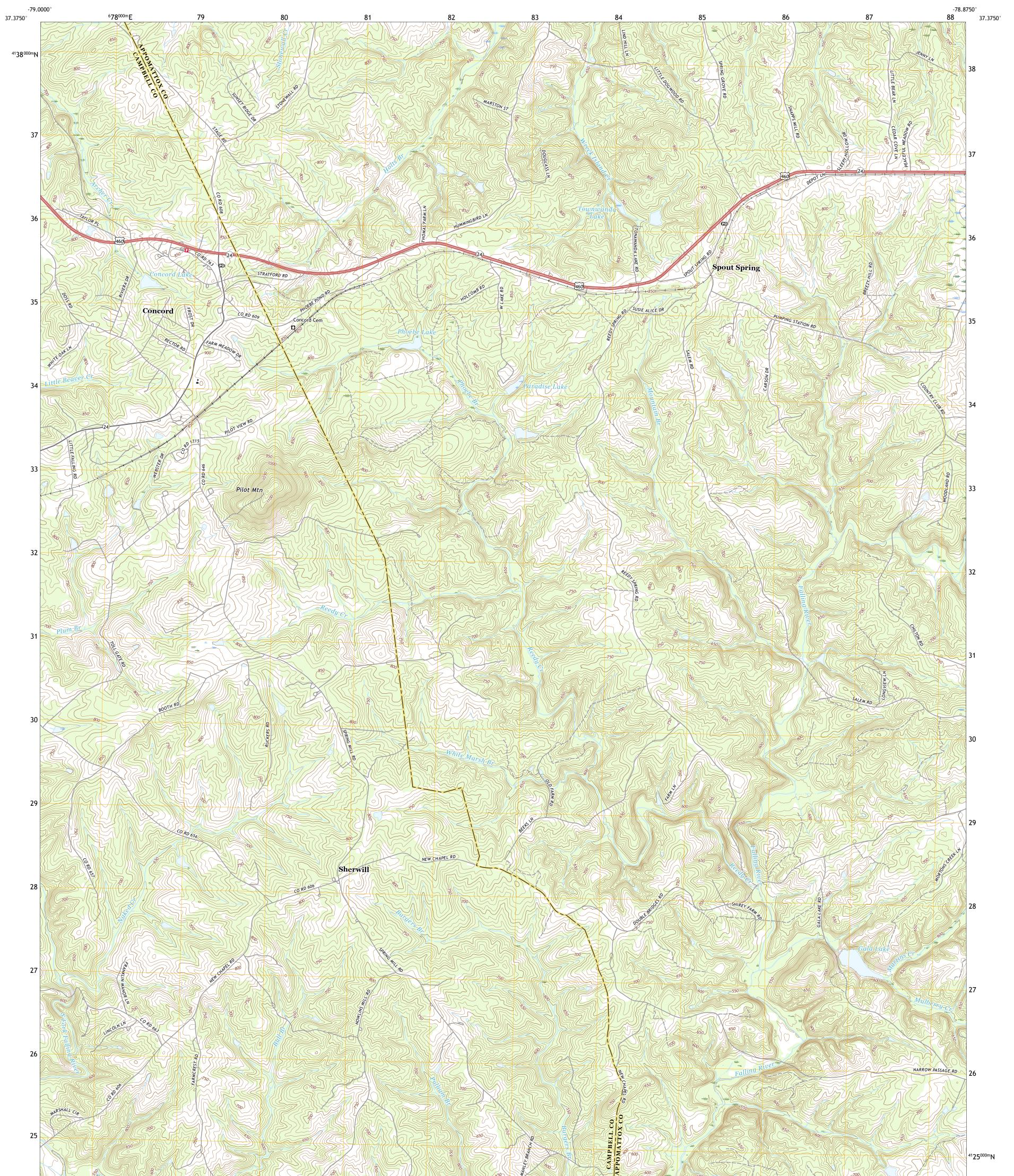
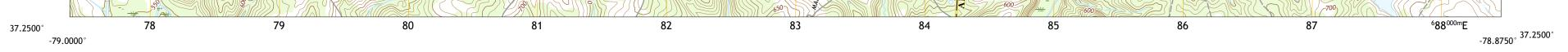




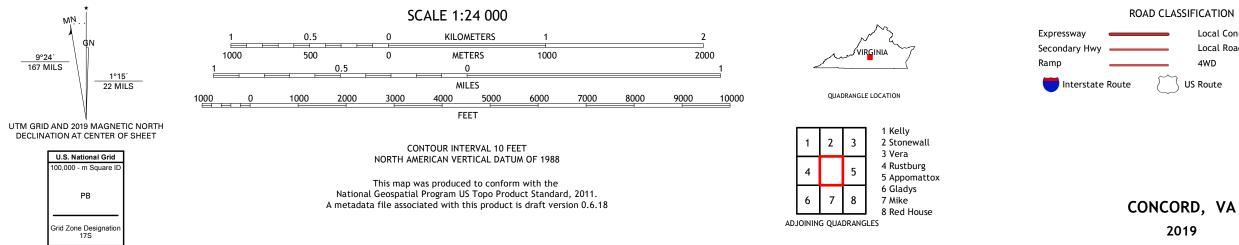
CONCORD QUADRANGLE VIRGINIA 7.5-MINUTE SERIES





Produced by the United States Geological Survey North American Datum of 1983 (NAD83) World Geodetic System of 1984 (WGS84). Projection and 1 000-meter grid:Universal Transverse Mercator, Zone 17S This map is not a legal document. Boundaries may be generalized for this map scale. Private lands within government reservations may not be shown. Obtain permission before entering private lands.

.....NAIP, June 2016 - September 2016 U.S. Census Bureau, 2016GNIS, 1979 - 2019National Hydrography Dataset, 1899 - 2018National Elevation Dataset, 2008 - 2017Multiple sources; see metadata file 2017 - 2018 Imagery.... Roads..... Names..... Hydrography..... Contours.....Boundaries.....Mu Wetlands... ..FWS National Wetlands Inventory 1982 - 1984



ROAD CLASSIFICATION Local Connector Local Road _____ 4WD US Route State Route

2019