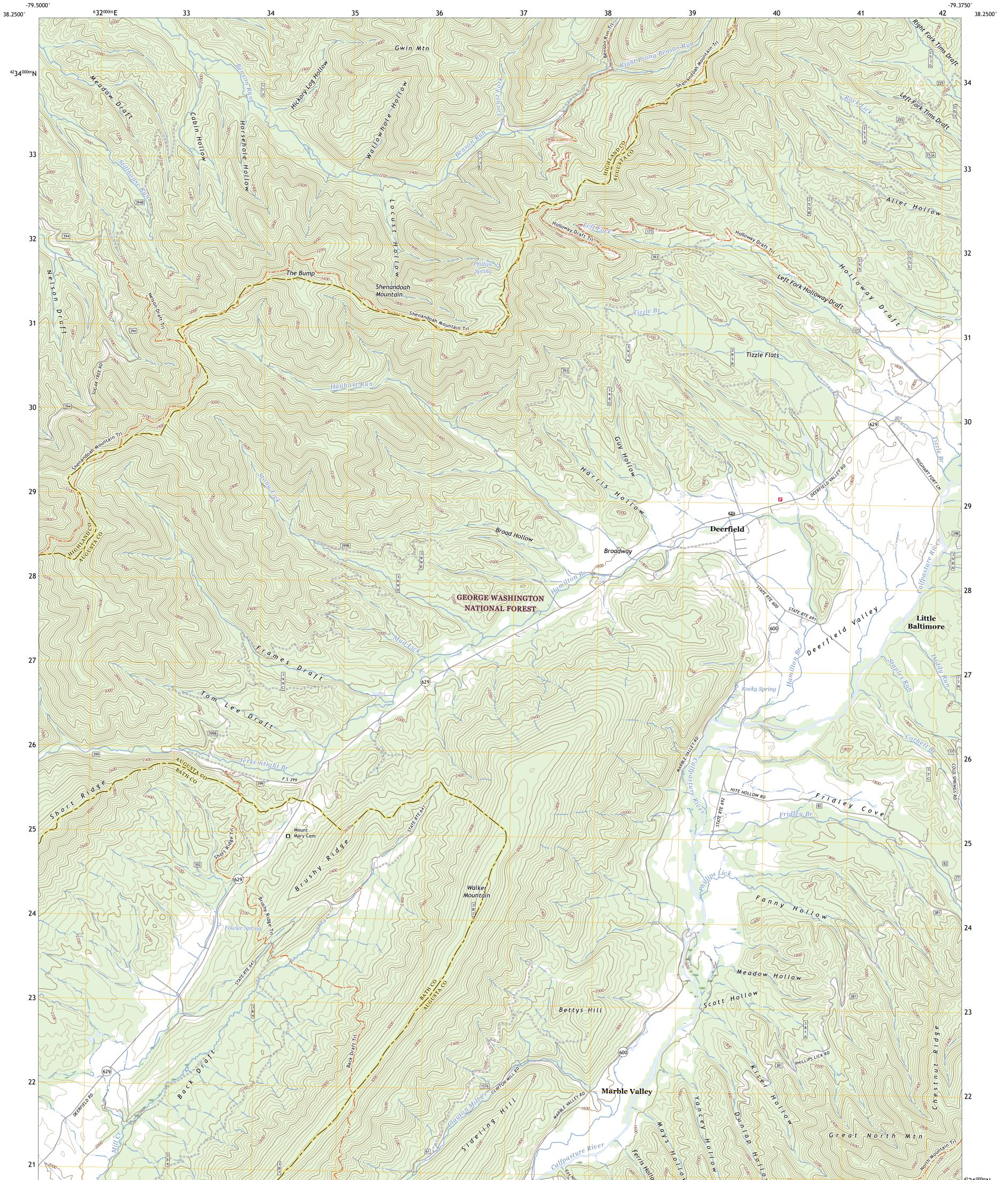
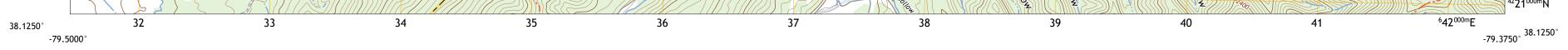




USSEST SEPARCE USSEST

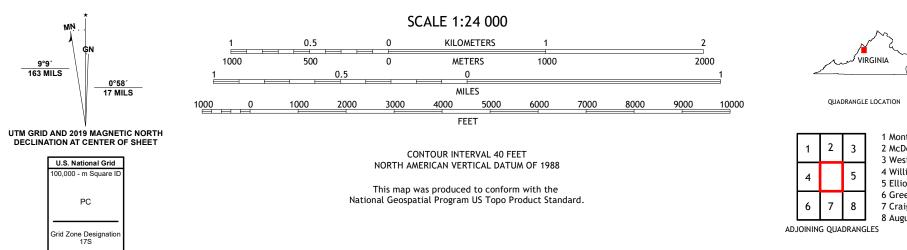
DEERFIELD QUADRANGLE VIRGINIA 7.5-MINUTE SERIES





Produced by the United States Geological Survey North American Datum of 1983 (NAD83) World Geodetic System of 1984 (WGS84). Projection and 1 000-meter grid:Universal Transverse Mercator, Zone 175 This map is not a legal document. Boundaries may be generalized for this map scale. Private lands within government reservations may not be shown. Obtain permission before entering private lands.

Imagery..... Roads...... ...NAIP, October 2018 - October 2018 Roads......U.S. Census Bureau, 2016 Roads within US Forest Service Lands.......FSTopo Data Names..... Hydrography... Contours..... Boundaries... Wetlands.....FWS National Wetlands Inventory 1982





VIRGINIA

1 Monterey SE

3 West Augusta

4 Williamsville

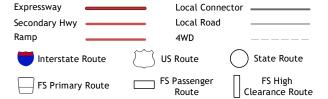
5 Elliott Knob

6 Green Valley

8 Augusta Springs

7 Craigsville

2 McDowell



Check with local Forest Service unit for current travel conditions and restrictions.

DEERFIELD, VA

2022