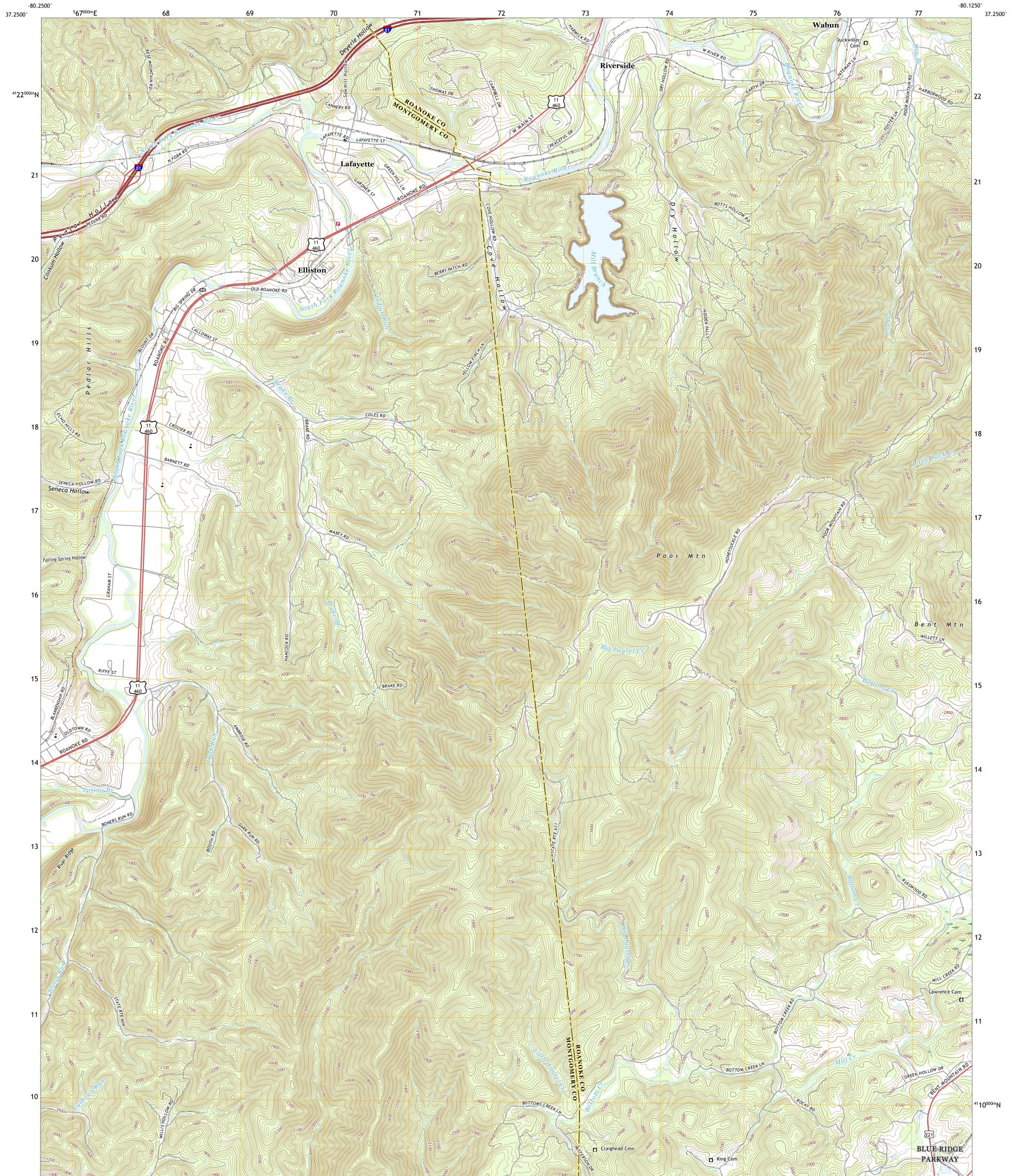
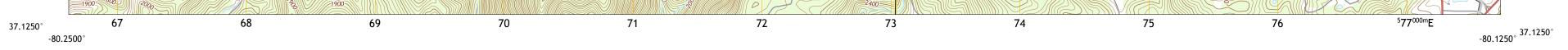


U.S. DEPARTMENT OF THE INTERIOR U.S. GEOLOGICAL SURVEY




ELLISTON QUADRANGLE VIRGINIA 7.5-MINUTE SERIES





Produced by the United States Geological Survey North American Datum of 1983 (NAD83) World Geodetic System of 1984 (WGS84). Projection and 1 000-meter grid:Universal Transverse Mercator, Zone 175 This map is not a legal document. Boundaries may be generalized for this map scale. Private lands within government reservations may not be shown. Obtain permission before entering private lands.

......NAIP, April 2016 - July 2016 U.S. Census Bureau, 2016GNIS, 1979 - 2019National Hydrography Dataset, 2002National Elevation Dataset, 1999 - 2001Multiple sources; see metadata file 2017 - 2018 Imagery.... Roads..... Names..... Hydrography..... Contours.... Boundaries..... Wetlands... ..FWS National Wetlands Inventory 1980 - 1982



NSN. 7 6 4 3 0 1 6 4 0 0 7 0 5 NGA REF NO. US GS X 2 4 K 1 4 1 3 8

State Route