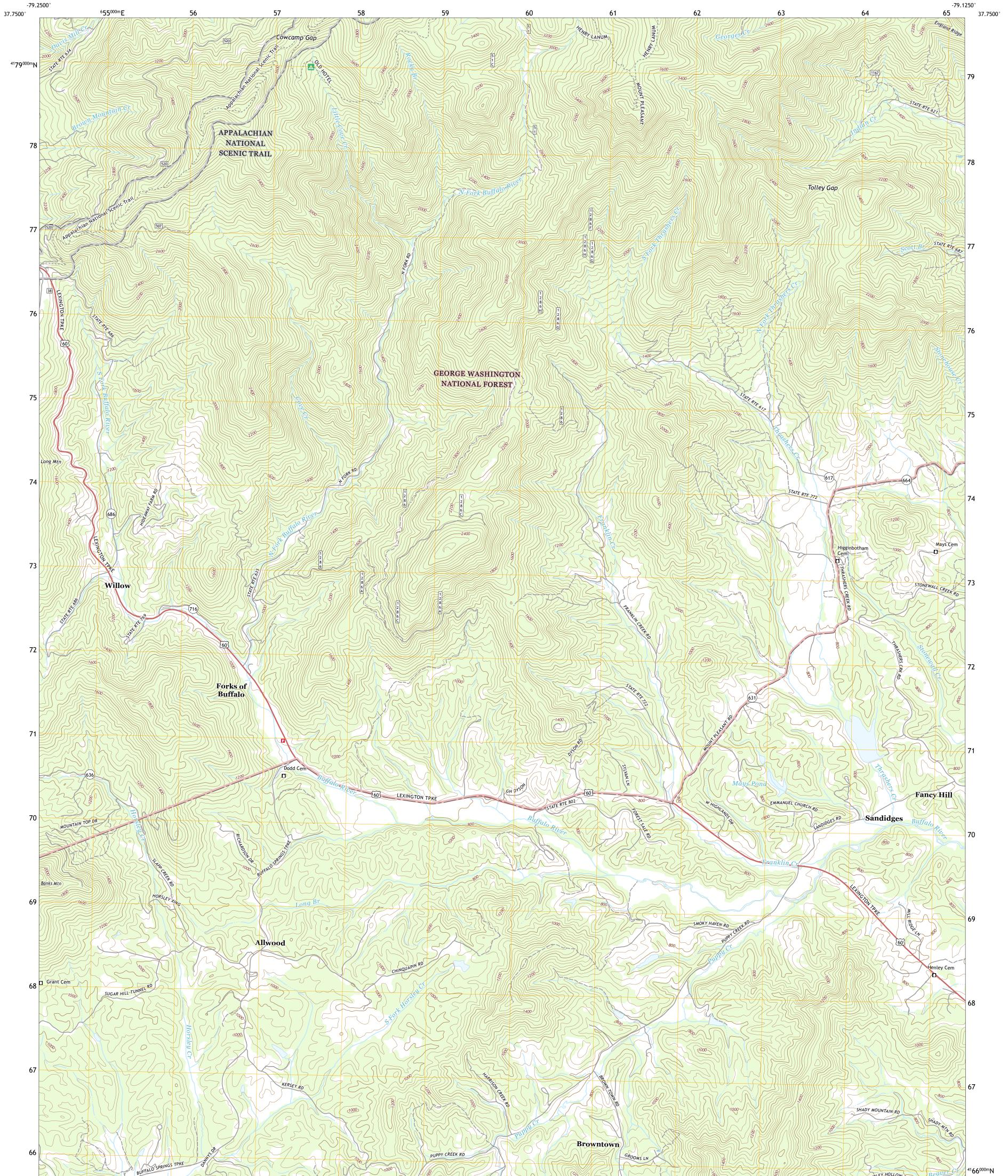
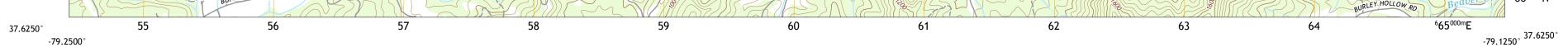




USEST SEPARCE USEST SEPARCE

FORKS OF BUFFALO QUADRANGLE VIRGINIA - AMHERST COUNTY 7.5-MINUTE SERIES



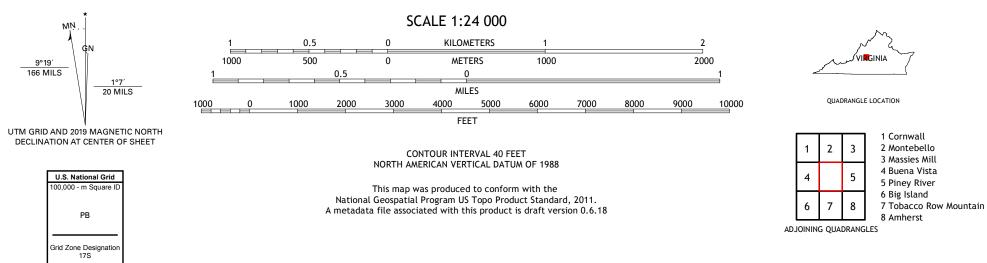


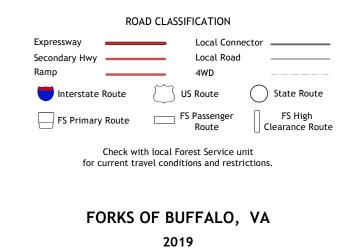
Produced by the United States Geological Survey North American Datum of 1983 (NAD83) World Geodetic System of 1984 (WGS84). Projection and 1 000-meter grid:Universal Transverse Mercator, Zone 17S This map is not a legal document. Boundaries may be generalized for this map scale. Private lands within government reservations may not be shown. Obtain permission before entering private lands.

..FWS National Wetlands 1982 Wetlands..... Inventory

MŅ.

9°19′ 166 MILS





NSN. 7 6 4 3 0 1 6 4 0 0 7 3 0 NGA REF NO. US GSX 2 4 K 1 5 8 2 4