


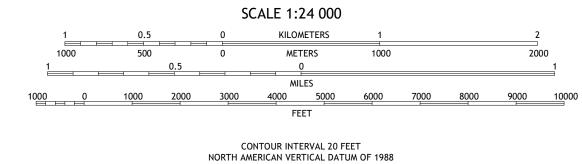
..FWS National Wetlands Inventory 1994 - 2001

Produced by the United States Geological Survey



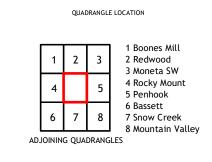
NA

Grid Zone Designati 17S



This map was produced to conform with the

National Geospatial Program US Topo Product Standard.



Secondary Hwy

Interstate Route