


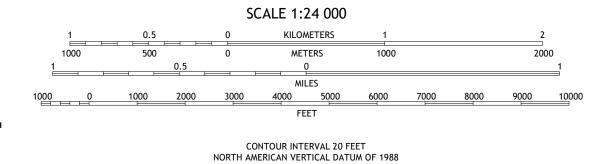
Wetlands

Produced by the United States Geological Survey

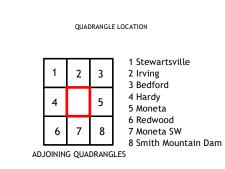
Wetlands...



Grid Zone Designati 17S



This map was produced to conform with the National Geospatial Program US Topo Product Standard.



Secondary Hwy

Interstate Route

Ramp