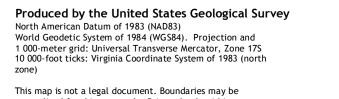




78°52'30"



⁶87

11 380 000FEET 688

⁶89

1° 21´ 24 MILS

UTM GRID AND 2016 MAGNETIC NORTH DECLINATION AT CENTER OF SHEET

U.S. National Grid

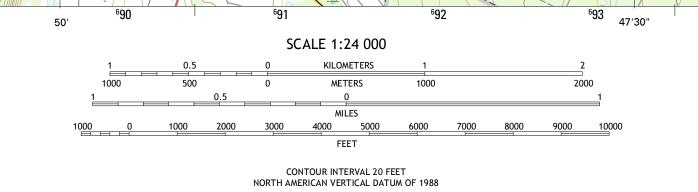
100,000-m Square ID

PC


Grid Zone Designatio 17S

9° 35′ 170 MILS

This map is not a legal document. Boundaries may be generalized for this map scale. Private lands within government reservations may not be shown. Obtain permission before entering private lands. 201



This map was produced to conform with the National Geospatial Program US Topo Product Standard, 2011. A metadata file associated with this product is draft version 0.6.19



⁶94

4

6

S8°15'