



Produced by the United States Geological Survey

This map is not a legal document. Boundaries may be generalized for this map scale. Private lands within government reservations may not be shown. Obtain permission before

North American Datum of 1983 (NAD83) World Geodetic System of 1984 (WGS84). Projection and 1 000-meter grid:Universal Transverse Mercator, Zone 18S

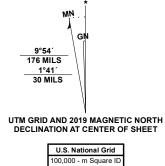
entering private lands.

Hydrography.....

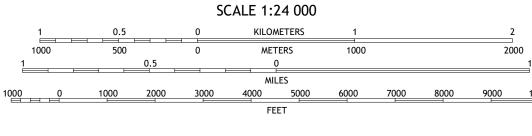
Imagery.... Roads..... Names.....

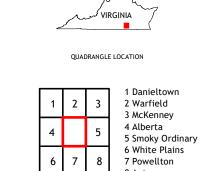
Boundaries....

Wetlands...



Grid Zone Designation





ADJOINING QUADRANGLES

8 Ante

